

Crescent Beach Yacht Club

South Surrey, BC V4A 2V4 Canada

Region: Vancouver Area BC Canada



Crescent Beach O Sector 20 Ave 20 Ave 20 Ave Map data ©2018 Google

Club Information

Commodore

Robert Pengelly robert.pengelly2017@gmail.com 604-538-9559

Club Contact Phone: 604-538-9559 Email: cbycevents@gmail.com WEB page: https://www.cbyc.info

Club House

Hours: Open Wed to Sun (Check club website for club hours) Comments: Clubhouse is above marina store

Local Area

Laundry: Yes Restaurants: Restaurant, Store & Beach within 15 min. walk

Transportation: BC Transit (bus) and taxi services are available.

Local Marine Services

Name: Crescent Beach Service Phone: 604.538.1441 Pump-Out: Yes Fuel: Yes Haul-Out: Yes VHF Channel: 66 Chandlery: Yes Other Information: On-site marine repairs also available.

Moorage

Moorage is with: Marina

GPS: 49° 03.417' N 122° 52.051' W

Location: Bridge 69 needs to open for passage -Contact bridge operator on VHF 66A or give 3 blasts on horn. Can also phone 604-538-3233

Dockage: Members' vacant slips.

Restricted Dates: None

Boater's Contact: Carol Charles

Contact Phone: 604-538-9666

Time Limit: 2 nights free

Rafting: Not Allowed

Terms: Reciprocal yacht club members are welcome to spend two free nights per month at Crescent Beach Marina. ? Slip assignments are on a first come first serve basis to a maximum of 2 boats per night. No rafting is permitted. ? A deposit will be required for a marina dock key. Additional days of moorage can be made with the Marina office. ? There is a 45' overall maximum and water and electricity is provided on the dock. There is no charge for power. Canada Customs clearing is available at the gas dock. ? Call ahead as space is limited. Crescent Beach Marina can be reached at (604) 538-9666 or on VHF 66A.

Facility Comments: Contact clubhouse for Wi Fi password.

Power: 15A,30A

WiFi: Yes

Water on dock: Yes

Restrooms Yes

Showers: Yes

Alternative Mooring Options: Anchorage, Marina

Alternative Mooring Notes: Anchorage in the river is very shallow at lower tides. Consult a tide chart prior to anchoring.



Deep Cove Yacht Club

4420 Gallant Avenue North Vancouver, BC V7G 1L2 Canada Region: Vancouver Area BC Canada



Club Information

Commodore

commodore@deepcoveyc.com <u>Club Contact</u> Phone: 604-929-1009 Caretaker or Office Email: officemanager@deepcoveyc.com WEB page: https://www.deepcoveyc.com

Club House

Hours: Hours vary. Office open T-Th 0900-1500. Comments: Bar & Dining Room. TV, Washroom, and Showers.

Local Area

Laundry: Yes

Restaurants: See www.deepcoveyc.com - Arms Reach Bistro, Osaka Japanese, Deep Cove Pizza, Honey Doughnuts, Raven Pub. Pharmacy. Kayak rental, Deep Cove Park, Playground, Beach, Liquor store, Medical clinics, Theatre/art gallery. Two shopping centres, both are 2.5km (1.55 miles) form club.

Transportation: North Shore Taxi 604-987-7171. Bus service to Vancouver & North Vancouver at Clubhouse.

Local Marine Services

Name:

Phone:

Pump-Out: No

Fuel: Yes

Haul-Out: Yes

VHF Channel: None monitored.

Chandlery: No

Other Information: Fuel in Deep Cove. There are also fueling and haul out services available in Vancouver Harbour, 8nm away and Port Moody.

Moorage

Moorage is with: Yacht Club

GPS: 49° 19.672' N 122° 56.775' W

Location: Deep Cove, Indian Arm in the District of North Vancouver, British Columbia, Canada.

Dockage: 250' Breakwater Float. VThe maximum vessel length shall not exceed 60 feet overall71

Restricted Dates:

Boater's Contact: Caretaker Vaughn

Contact Phone: 604-999-9960 or 604-929-1009

Time Limit: Reciprocal members shall be limited to a maximum of 12 days a year total. Not more than 3 consecutive days between July 1 and August 31, 5 consecutive days between September 1 and June 30, and no two stays within a two week period. No vessel may be left unattended overnight. Please note that 30A power is not available.

Rafting: Allowed

Terms: Moorage is restricted to the North, Seaward and South sides of A Dock only. First two days FREE. After two days - \$1.00 ft per day plus a \$5.00 a day Utility fee. There will be no charge for visits of 3 hours or less. All visitors are REQUIRED to provide proof of \$2m liability insurance. All visitors are required to report to the Custodian. Suggest you call ahead.

Facility Comments: Gate key from Caretaker with a \$20 deposit

Power: 15A

WiFi: Yes

Water on dock: Yes

Restrooms Yes

Showers: Yes

Alternative Mooring Options: None

Alternative Mooring Notes: Deep Cove North Shore Marina & Rentals at NE corner of Deep Cove does NOT accept transient moorage. The Government Dock to the South of the Club is for for temporary moorage only - No overnight moorage.

False Creek Yacht Club

Region: Vancouver Area BC Canada

No

1A

1661 Granville Street — 1661 Granville Street - 3rd floor Vancouver, BC V6Z 1N3 Canada



Club Information

Commodore

Craig Douglas commodore@fcvc.com

Club Contact

Phone: 604-682-3292

Email: fcyc@fcyc.com

WEB page: https://www.fcyc.com

Club House

Hours: Wed-Fri. (1700-2200). Meal service until 2100.

Comments: -Club Lounge on 3rd floor of nearby building -Free wireless internet in lounge.

Local Area

Laundry: Yes Restaurants: Nearby on Granville Island and the Citv

Transportation: Nearby

Local Marine Services

Name: Granville Island Boatyard Phone: 604 685 6924 Pump-Out: Yes Fuel: Yes Haul-Out: Yes VHF Channel: 66A Chandlery: No Other Information:

Moorage

Moorage is with: Yacht Club

GPS: 49 ° 16.40' N 123 ° 08.30' W

Location: North side of False Creek. Check-in office on the dock under the Granville Bridge.

Dockage: Depends on availability of vacant member slips

Restricted Dates: Sailpast - 1st Saturday in May

Boater's Contact: dock manager

Contact Phone: 604-648 2628

Time Limit: -Free 1 night per season -Availability depending on vacant FCYC members' slips at time of arrival, and subject to maximum three (3) reciprocals in the Marina at any one time. -

Rafting: Not Allowed

Terms: Reservations are limited. Check availability on arrival.

Facility Comments: -Key deposit-Proof of \$2M Insurance - \$5 utilities -Wireless internet available on the dock. -Free WIFi available in the lounge -Make use of club lounge facilities on 3rd floor of nearby building

Power: 15A.30A

WiFi: Yes

Water on dock: Yes

Restrooms Yes

Showers: Yes

Alternative Mooring Options: Anchorage, Marina

Alternative Mooring Notes: nearby in False Creek. Anchoring permits required for over 8 hours, and are available at Heather Civic Marina. They are free of charge.



International Yacht Club

P.O. Box 75339 RPO White Rock Surrey, BC V4A 0B1 Canada Region: Vancouver Area BC Canada



Club Information

Commodore

Tracey Ganert Fleetcaptain@iycbc.ca 604 791 1617

Club Contact

Phone: Port Captain Mike Skulsky 604.240.7978 Email: iycbc.ca@gmail.com

WEB page: https://www.iycbc.ca

Local Area

Laundry: Yes Restaurants: Restaurants, bars, groceries, in Blaine, WA.

Transportation:

Local Marine Services

Name: Fuel is available at Semiahmoo Marina Phone: 360 371 0440 Pump-Out: Yes Fuel: Yes Haul-Out: No VHF Channel: 68 Chandlery: No

Other Information: Vessel repair facilities at marina are limited. Marine hardware or supplies are available in Bellingham

Moorage

Moorage is with: Marina

GPS: 48° 59.50' N 122° 45.93' W

Location: Drayton Harbor - Semiahmoo Bay -Blaine Marina is the first entrance to port and is marked by a red triangle.

Dockage: 190' total - for 3 boats

Restricted Dates:

Boater's Contact: Roland or Andy

Contact Phone: 7789916912

Time Limit: 2 separate / month Fellow Boaters and Club Members, Due to the CoVid pandemic the International Yacht club of BC is temporarily suspending Reciprocal Privileges at Blaine Marina, WA. until such a time as the US- Canadian Border Reopens.

Rafting: Not Allowed

Terms: If entering from Canada, clear customs at Pt Roberts. Vessels entering Canada customs clearance is avail at the White Rock pier in Semiahmoo Bay.

Facility Comments: WiFi can be unreliable

Power: 30A

WiFi: Yes

Water on dock: Yes

Restrooms Yes

Showers: Yes

Alternative Mooring Options: Anchorage, Marina

Alternative Mooring Notes: anchorage in Bay between break water and Semiahmoo Resort. Exposed to SE and SW winds.



Royal City Yacht Club

#302 4753 River Road West Delta, BC V4K 1R9 Canada

Region: Vancouver Area BC Canada



Club Information

Commodore Stephen Hobbs sdahobbs@telus.net Club Contact Phone: Email: reciprocal@royalcityyachtclub.com WEB page: https://www.royalcityyachtclub.com/

Local Area

Laundry: No

Restaurants: Short dinghy ride to town Ladner on Fraser R. Visit Reifel Bird Sanctuary & historic Ladner. Shopping & liquor 1 - 2 miles away.

Transportation: Delta taxi 604-943-1111

Local Marine Services

Name:

Phone:

Pump-Out: Yes

Fuel: Yes

Haul-Out: Yes

VHF Channel:

Chandlery: No

Other Information: No services at marina at this time (2024) other than what is ticked above, as the marina and area are undergoing major redevelopment. Taxi is the best way to get into Ladner for shopping. Limited marine hardware available at Dunbar Lumber.

Moorage

Moorage is with: Marina GPS: 49° 06.869' N 123° 04.618 W

Location: South Arm of the Fraser River - 9 miles from ocean - On Deas Slough. In Delta in community of Ladner.

Dockage: 100' - max vessel length 60'

Restricted Dates:

Boater's Contact: Marina Office - Dave

Contact Phone: 604-946-1244 (ext 0)

Time Limit: 24 hours - 2 days/year.

Rafting: Not Allowed

Terms: Call in advance. Dockside depth 10'.

Facility Comments: Phone available at marina office.

Power: 30A

WiFi: No

Water on dock: Yes

Restrooms No

Showers: No

Alternative Mooring Options: Anchorage

Alternative Mooring Notes: Usually lots of reciprocal space available. We do not send out reciprocal letters. All information is on this website and our dock is open to any yacht club member.



Royal Vancouver Yacht Club -Coal Harbour

3811 Point Grey Road Vancouver, BC V6R 1B3 Canada Region: Vancouver Area BC Canada



Club Information

Commodore Cedric Burgers commodore@royalvan.com <u>Club Contact</u> Phone: 604-688-4578 Email: reception@royalvan.com WEB page: https://www.royalvan.com

Local Area

Laundry: No

Restaurants: Breakfast, Lunch, Snacks at Mermaid Inn 8:30 - 4 pm daily.

Transportation: Taxi. Trolley bus through park in summer.

Local Marine Services

Name:

Phone:

Pump-Out: Yes

Fuel: Yes

Haul-Out: Yes

VHF Channel: 66A

Chandlery: Yes

Other Information: 1 km to fuel. Pump-out after 4 pm. Haul out in False Creek. Marine Stores near.

Moorage

 Moorage is with: Yacht Club

 GPS: 49° 17.70' N
 123° 07.85' W

Location: Call on way in for slip assignment - Moorage is very limited.

Dockage: As available - Assigned by Dockmaster.

Restricted Dates:

Boater's Contact: Marcus D'Aubin

Contact Phone: 604-688-4578

Time Limit: 2 nights/year. Additional at \$1/ft/night. Please Note: Reciprocal moorage is NOT available at outstations.

Rafting: Allowed

Terms: Call on way in for slip Assignment. Moorage is limited. Coal Harbour is preferred moorage.

Facility Comments: Ice, Garbage, & Phone. Daily services fee \$5.

Power: 30A,50A

WiFi: No

Water on dock: Yes

Restrooms Yes

Showers: Yes

Alternative Mooring Options: Marina

Alternative Mooring Notes: Rafting allowed in certain situations if not blocking other boats.

Royal Vancouver Yacht Club -Jericho

Region: Vancouver Area BC Canada

English Bay Beach

KITSILANO

O WEST EN Granville Island

0

99

Public Market

W 16th Ave

Map data ©2018 Google

3811 Point Grev Road Vancouver, BC V6R 1B3 Canada



Club Information

Commodore

Cedric Burgers

commodore@royalvan.com

Club Contact

Phone: 604-224-1344 Sterling Nolette

Email: reception@royalvan.com

WEB page: https://www.royalvan.com

Club House

Hours: 9 am-10 pm (7 days/wk) Comments: Marine Lounge: Full food & beverage service; jacket & tie required. Mon - Sat 11:30 am-9:30 pm. Sun. 12 noon-9 pm.

Local Area

Laundry: No

Restaurants: Model Room / Star & Dragon: neat sailing attire. Star & Dragon Breakfast: Sat & Sun 8:30 - 11:30 am.

Transportation: Public bus, taxi

Local Marine Services

Name: Phone: Pump-Out: Yes Fuel: Yes Haul-Out: Yes VHF Channel: 66A Chandlery: Yes Other Information: 5 kms to fuel. Haul-Out at False Creek, Marine stores near.

Moorage

W 4th Ave

Moorage is with: Yacht Club GPS: 49° 16.513' N 123° 11.143' W

WEST POINT GREY

Location: Clear customs (concrete dock - NE corner). Then call for slip assignment.

Dockage: Slips & lineal moorage as available.

Restricted Dates:

University

Versity Blvd

Endowment Lands

aional Park

Boater's Contact: Mark Montrose

Contact Phone: 604-224-1033

Time Limit: 2 nights/year - \$5 daily utility fee. Additional days \$1/ft/night. Reciprocal moorage not available at outstations.

Rafting: Not Allowed

Terms: Call ahead. Reciprocal moorage is very limited.

Facility Comments: Ice, Garbage, & Phone. Daily services fee \$5. Green Marina certification received at Jericho, in progress at Coal Harbour.

Power: 15A

WiFi: Yes

Water on dock: Yes

Restrooms Yes

Showers: Yes

Alternative Mooring Options: None

Alternative Mooring Notes: Alternate marinas in False Creek. Anchorage to West of Jericho docks available but not normally recommended.



Vancouver Rowing Club

450 Stanley Park Drive — 450 Stanley Park Drive Vancouver, BC V6G 3E2 Canada Region: Vancouver Area BC Canada



Club Information

Commodore

Jennifer Ross commodore@vancouverrowingclub.ca 604-401-5279

Club Contact

Phone: 604-687-3400

Email: office@vancouverrowingclub.ca

WEB page: https://http://www.vancouverrowingclub.ca

Club House

Hours: Office: Mon-Fri 0900-1700 Sat&Sun 1000-1600. Members Bar: Tues-Sun. Comments: One of the heritage buildings in Vancouver

Local Area

Laundry: No Restaurants: Many within walking distance Transportation: Bus service

Local Marine Services

Name: Wright Mariner Supply & Yacht Services Phone: (604) 682-3788

Pump-Out: No

Fuel: No

Haul-Out: No

VHF Channel:

Chandlery: Yes

Other Information: Fuel nearby on floating barge at entrance to Coal Harbour. Pump out at every slip.

Moorage

Moorage is with: Yacht Club

GPS: 49° 17.779' N 123° 08.031' W

Location: Guest Dock near clubhouse. See "Linked Page".

Dockage:

Restricted Dates:

Boater's Contact: Michelle

Contact Phone: 604-687-3400

Time Limit: VRC will match what the reciprocal club offers, up to a maximum of two days free. Add'I at \$ 2/ft/day. Maximum stay 7 days. Longer possible if space permits. Reservations recommended.

Rafting: Not Allowed

Terms: Dock at guest dock & go to office for berth. Power available \$5/day. Pump-out available at every slip.

Facility Comments: \$50 deposit required for access fob. Ice. Garbage shed. No charcoal BBQs on docks. Laundry within 15 min. walk.

Power: 20A,30A

WiFi: Yes

Water on dock: Yes

Restrooms Yes

Showers: Yes

Alternative Mooring Options: Marina

Alternative Mooring Notes: Royal Vancouver Yacht Club Coal Harbour Marina Bayshore West Marina



Nanaimo Yacht Club

400 Newcastle Avenue Nanaimo, BC V9S 4J1 Canada

Region: BC Islands BC Canada



Club Information

Commodore

Jeff Reis <u>Club Contact</u> Phone: 250-754-7011 Email: nyc@nanaimoyc.ca WEB page: https://www.nanaimoyc.ca

Club House

Hours: Depends on season. Look for posted Notices on the club's webpage. See Dock Map on LINK below.

Comments: link

Local Area

Laundry: Yes

Restaurants: Many restaurants & stores available. 'Thrifty's Foods' will deliver. Map with walking distances available at the NYC office. Check out what is happening in Nanaimo at www.tourismnanaimo.com

Transportation: Taxi, bus, car rental. See office for details.

Local Marine Services

Name: Many - See office for listings or suggestions.

Phone:

Pump-Out: Yes

Fuel: Yes

Haul-Out: Yes

VHF Channel:

Chandlery: Yes

Other Information:

Moorage

Moorage is with: Yacht Club

GPS: 49° 10.669' N 123° 56.395' W

Location: Reciprocal moorage is available on outside of "K" dock, (south side from east corner to mast tower only.)

Dockage: 310 ft. - 'K' dock, between East corner and mast tower.

Restricted Dates: Nanaimo Yacht Club Sailpast - May 5. SIN Regatta Race week - June 28th - 30th For most upto-date information see: https://www.nanaimoyc.ca/sin

Boater's Contact: Main Office / Rusty Kostka - Operations Manager

Contact Phone: 250-754-7011

Time Limit: Visitor Moorage is open for Reciprocal use. Maximum 5 days recip. moorage per 30 day period.

Rafting: Not Allowed

Terms: There is a \$5.00 service fee for each night. Moorage fees charged after 1st night for reciprocals : \$1.00/foot. Proof of 2,000.000 liability insurance required. Leave 3 feet between visiting boats to allow for max. number of boats. Please tie dinghies along side your boat. Maximum vessel length 60 ft. overall (includes dinghy, davits, etc.)

Facility Comments: Pump-out station for registered guests. Returnable beverage container - bottom of ramp. Garbage and recyclable mixed item bins are located on the south parking lot. (Must pick up key from the office).

Power: 30A

WiFi: Yes

Water on dock: Yes

Restrooms Yes

Showers: Yes

Alternative Mooring Options: Mooring Balls, Anchorage, Marina

Alternative Mooring Notes: Nanaimo Boat Basin or anchorage at Newcastle Marine Park (Saysutshun). Additional paid moorage at various marinas along Newcastle Channel.



Schooner Cove Yacht Club

Region: BC Islands BC Canada

P.O. Box 9 Nanoose Bay, BC V9P 9J9 Canada



Club Information

Commodore

Jim Dutton commodore@scyc.ca <u>Club Contact</u> Phone: Email: reciprocal@scyc.ca WEB page: <u>https://www.scyc.ca</u>

Local Area

Laundry: Yes

Restaurants: Nanoose Bay Cafe restaurant located at Fairwinds Marina. Nearby (within 1km) is Fairwinds 18 hole Golf Course. Contact Quality Foods for food & deliver orders(250-468-7131).

Transportation: Oceanside Taxi 250-954-8294. Budget Rent-a-Car - delivered to marina (250-468-7131)

Local Marine Services

Name: Phone: Pump-Out: Yes Fuel: Yes Haul-Out: No VHF Channel: 66A (low) Chandlery: No

Other Information:

Moorage

Moorage is with: Marina

GPS: 49° 17.250' N 124° 08.050' W

Location: Use Navigation charts ** Caution: Schooner Reef **

Dockage: 100' Total

Restricted Dates:

Boater's Contact: Marina office (located on lower floor of the foreshore building)

Contact Phone: 250-468-5364

Time Limit: 2 non-consecutive nights/year: subsequent nights at marina rates.

Rafting: Not Allowed

Terms: Call marina ahead for slip assignment, reciprocal space is available on first come first serve basis. 15' depth at 0 tide. Summer Hours: 7-7; Winter hours: 10 - 4 (closed Weds). Power 15-30 amp for fee.

Facility Comments: Marina office & washrooms etc are located on lower floor of the foreshore building. Internet 'Shaw go WiFI'

Power: 15A,30A,50A

WiFi: No

Water on dock: Yes

Restrooms Yes

Showers: Yes

Alternative Mooring Options: None

Alternative Mooring Notes: Very small cove hence no anchorage or mooring balls - closest mooring / anchorage spot in located 3nmiles NW in NW Bay



Silva Bay Yacht Club

Silva Bay Yacht Club — P.O. Box 154 Gabriola Island, BC V0R 1X0 Canada Region: BC Islands BC Canada



Club Information

Commodore

Debbie Erdos

commodore@silvabayyachtclub.com

Club Contact

Phone: 778-674-7665, Robert Erdos Staff Captain/Reciprocals

Email: info@silvabayyachtclub.com

WEB page: https://www.silvabayyachtclub.com

Local Area

Laundry: Yes

Restaurants: Page's market has coffee, bread, vegetables, ready made meals etc. Sunday market in season. Food truck in season. Silva Bay Pub temporarily closed. 14 Km to Gabriola village.

Transportation: Island Taxi. Gulf Islands Seaplanes. Kayak, mountain bike, & moped rentals. Gertie Bus

Local Marine Services

Name:

Phone:

Pump-Out: No

Fuel: Yes

Haul-Out: No

VHF Channel: 66A

Chandlery: No

Other Information: Gas, Diesel and Marine charts at Page's Marina. Woodfire Restaurant food truck during summer.

Moorage

Moorage is with: Marina

GPS: 49° 08.889' N 123° 41.807' W

Location: Page's Resort & Marina - SE Gabriola Island

Dockage: 40' on signed dock E10. Extra moorage may be available when member slips at Page's are vacant.

Restricted Dates:

Boater's Contact: Gloria Hatfield

Contact Phone: 250-247-8931

Time Limit: From May 1-Sept 30: 1 day/month. From Oct 1-April 30: 2 days/month

Rafting: Not Allowed

Terms: \$10.00/night (30 amp) No reservations Call Page's for docking instructions via radio. After hours dock at E10 - register in AM Fly your burgee and have your current membership card ready

Facility Comments: Page's Resort has resort facilities with Cottages, Camping, Picnic area with Barbecue, Phone, Garbage, small store.

Power: 30A

WiFi: Yes

Water on dock: No

Restrooms Yes

Showers: Yes

Alternative Mooring Options: Marina

Alternative Mooring Notes: At Page's Marina or Silva Bay Marina



Royal New Zealand Yacht Squadron

Region: New Zealand N/A New Zealand

P.O. Box 46-182 Herne Bay Auckland, N/A 1147 New Zealand



Club Information

Commodore Club Contact Phone: Email: WEB page: https://http://www.rnzys.org.nz

Local Area

Laundry: Restaurants: No Transportation: None

Local Marine Services

Name: Phone: Pump-Out: Fuel: Haul-Out: VHF Channel: Chandlery: Other Information:

Moorage

Moorage is with: **GPS:** 36° 50.135S 174° 44,723F Location: Dockage: **Restricted Dates: Boater's Contact: Contact Phone:** Time Limit: Rafting: Terms: **Facility Comments:** Power: WiFi: Water on dock: Restrooms Showers: **Alternative Mooring Options:** Alternative Mooring Notes:



Semiahmoo Yacht Club

701 Harrison Ave, P.O. box 2266, — Blaine Marina, 325 Marine drive Blaine, WA 98231 United States

Region: Northern Inland Waters WA United States



Club Information

Commodore

Bruce Dalzell

commodore@semiahmooyachtclub.org

Club Contact

Phone:

Email: commodore@semiahmooyachtclub.org

WEB page: https://www.semiahmooyachtclub.org

Local Area

Laundry: Yes

Restaurants: Yes, several restaurants and grocery stores within walking distance.

Transportation:

Local Marine Services

Name: Onboard Marine

Phone: 360-332-5051

Pump-Out: Yes

Fuel: No

Haul-Out: Yes

VHF Channel: 16

Chandlery: No

Other Information: Groceries and shops are within walking distance of marina.

Moorage

GPS: 48° 59.50' N 122° 45.90' W

Moorage is with: Marina

Location: Near the town of Blaine. In Drayton Harbor, close to the Canadian border. After entering Drayton harbor, the Blaine Harbor marina is the first entrance to port and is marked by a red triangle on the breakwater. keeping the red triangle and the breakwater to starboard proceed to the boathouse floats, once past the boathouses, turn left. The reciprocal dock is 50 feet of the visitor dock which is connecting the bathouses with the shore via Gate 2.

Dockage: SYC reciprocal moorage is for one vessel up to 50 feet (overall), on the visitors dock at Blain Harbor Marina Gate 2' first come first serve , no reservations, no rafting.

Restricted Dates:

Boater's Contact: Harbor Master or his designee

Contact Phone: 360-647-6176

Time Limit: 2 consecutive nights per month at visitor dock, gate 2. These 2 consecutive must be separated by 7 nights out. Additional moorage at regular rates may be available. Please register at the harbor master office and present member card. Fly Burgee. there is a small fee of \$5.00 per night for electricity.

Rafting: Not Allowed

Terms: Port or starboard tie , no rafting , Water and electricity available.

Facility Comments: the visitor float is equipped with potable water, 30 and 50 amp shore power and a portable holding tank pump out cart.

Power: 30A,50A

WiFi: Yes

Water on dock: Yes

Restrooms Yes

Showers: Yes

Alternative Mooring Options: Marina

Alternative Mooring Notes: Arrange directly with Blaine Harbor Marina staff



Anacortes Yacht Club

611 Rotary Park Lane — 611 Rotary Park Lane Anacortes, WA 98221 USA



Club Information

Commodore

Jim Oschmann commodore@anacortesyachtclub.org 360-293-5277

Club Contact

Phone: 360-293-5277

Email: info@anacortesyachtclub.com

WEB page: https://www.anacortesyachtclub.org

Club House

Hours: Open Fridays at 17:30 for social hour. Second Friday monthly meetings. Fourth Fridays \$5 dinner night. Summers open Wednesdays after racing.

Comments: NE end of Cap Sante Boat Haven - near P & Q docks.

Local Area

Laundry: Yes

Restaurants: Near

Transportation: SKAT (Skagit Transit bus), Merts Taxi, Rental cars available in town.

Local Marine Services

Name: Several nearby - directory at dock box or marina Phone:

Pump-Out: Yes

Fuel: Yes

Haul-Out: Yes

VHF Channel: 66A

Chandlery: Yes

Other Information:



Moorage

Moorage is with: Marina

GPS: 48° 30.750' N 122° 36.300' W

Location: End of O dock April 1st through October 1st. C-10 October through March (NOTE: rafting not allowed on C dock)

Dockage: End of "O", Max available 83 feet (two slips; 45 and 38f

Restricted Dates: Reciprocal dock closed to visitors as follows: 1 When posted for Windermere Regatta

Boater's Contact: Harbormaster

Contact Phone: 360-293-0694 / 360-661-5000 (after hours)

Reimbursement: \$15 per night w/without electricity. Pay by square/credit card using Qr code at dock kiosk or URL below. NO CASH

https://checkout.square.site/buy/FHMXHZSLXG23Q3G4WKYBDZ (right click URL to access)

Time Limit: Two slips at end of O dock. April - Sept - 2 nights/month - 6 days/year max. / Oct. - March -Single slip at Cdock Slip 10.

Rafting: Allowed

Terms: Summertime (May thru October) 2 slips - "O" 91 (50 ft. max.) & "O" 98 (33 ft. max). Wintertime single slip at C-10. No reservations, first come first served. Sign in at the kiosk and fly yo burgee. Rafting must be permitted to 2 abreast limit, no overhang into fairway. Moorage with or without electrical hookup is \$15.00 p night starting April 1st, 2022. See kiosk.

Facility Comments: Contact Marina Office during office hours for washroom access

Power: 30A

WiFi: Yes

Water on dock: Yes

Restrooms Yes

Showers: Yes

Alternative Mooring Options: Marina

Alternative Mooring Notes:

Region: Northern Inland Waters WA USA



Bellingham Yacht Club

2625 So. Harbor Loop Drive Bellingham, WA 98225 USA Region: Northern Inland Waters WA USA



Club Information

Commodore

Cathy Herbold commodore@byc.org 360-733-7390

Club Contact Phone: 360-733-7390 Email: commodore@byc.org WEB page: https://www.byc.org

Club House

Hours: 5p-9p Tues - Fri

Comments: Bar & Lounge "Fri@Five" (1st & 3rd Fridays) Wednesday Burgers & Brew Thursday Carne Asada Taco Night Guests must be signed in by a BYC member and wear name badge

Local Area

Laundry: Yes

Restaurants: Americas Cup Coffee (360)594-4660, Web Locker Restaurant (360)676-0512, Nikki's Bar & Restaurant (360)332-2505,

Transportation: Taxi - Yellow Cab 360-733-8294 (TAXI)

Local Marine Services

Name: Seaview North Boatyard

Phone: (360) 676-8282

Pump-Out: Yes

Fuel: Yes

Haul-Out: Yes

VHF Channel: N/A

Chandlery: Yes

Other Information: Full-service Port. Redden Marine Supply (360) 733-0250, LFS Marine Supplies (360) 734-3336, Squalicum Canvas & Sail Repair (360)733-4353, Top-to-Bottom Dive Marine Services (360)671-7022, San Juan Electronics (360)733-6264, Tri-County Dies

Moorage

Moorage is with: Yacht Club

GPS: 48 ° 45.448' N 122 ° 30.305' W

Location: Guest Dock in front of Clubhouse.

Dockage: 100' total for 2 - 4 boats

Restricted Dates: Opening Day - 1st Saturday in May, Bellingham Youth Regatta - Aug 9-10, 2014, PITCH Regatta - Labor Day Weekend 2014, PAC RIM Regatta - Sept 7-13, 2014, Dale Jepson One Design Regatta - Sept 19-21, 2014

Boater's Contact:

Contact Phone:

Reimbursement: N/A

Time Limit: 3 days

Rafting: Not Allowed

Terms: First come first served basis. Moorage envelopes available at east end of dock near ramp. The first night's moorage is free; thereafter, the moorage is \$.50/foot per night. Power on the dock is \$5.00 per day for each day used. Moorage is limited to three days except by special arrangement.

Facility Comments: Shower & Restrooms at top of ramp Propane, 4000 lbs lifts, boat ramp. All Local Facilities available from Squalicum Harbor. 24 hr Harbor Office & Gate Codes 360-739-8131

Power: 30A

WiFi: Yes

Water on dock: Yes

Restrooms Yes

Showers: Yes

Alternative Mooring Options: Marina

Alternative Mooring Notes: Squalicum Harbor VHF 16 or phone (360) 676-2542 Visitor moorage is located on side-tie docks at Gates 3,9, and 12. No reservations accepted and is assigned first-come, firstserved basis.



Corinthian Yacht Club of Bellingham

P.O. Box 101 Bellingham, WA 98227 USA



Region: Northern Inland Waters WA USA



Moorage

Club Information

<u>Commodore</u> Greg Hartgraves greg.hartgraves@hotmail.com 650 553 6258

Club Contact

Phone:

Email:

WEB page: https://www.cycbellingham.org

Local Area

Laundry: Yes

Restaurants: Anthonys, The Loft, Heart Fire, Hotel Bellwether, Nicki's Bella Marina, Weblocker

Transportation: contact port for possible rides to local shops

Local Marine Services

Name: Phone: Pump-Out: Yes Fuel: Yes Haul-Out: Yes VHF Channel: 16 Chandlery: Yes Other Information: Full-service Port. LFS within walking distance.

Moorage is with: Marina

GPS: 48° 45.411' N 122° 29.952' W

Location: East entrance Squalicum Hbr - Gate 9 - "O" dock

Dockage: 40' - See link below and Linked Page for details. http://www.cycbellingham.org/reciprocal_guests.html

Restricted Dates:

Boater's Contact: Office

Contact Phone: 360-676-2542

Time Limit: 24 hours

Rafting: Not Allowed

Terms: CYC members' vacant berths only. See blue star movisitor dock. Register with Port of Bellingham, inform port that will bill us. Full details at https://cycb.clubexpress.com/content.aspx?page_id=22&

Facility Comments:

Power: 30A

WiFi: Yes

Water on dock: Yes

Restrooms Yes

Showers: Yes

Alternative Mooring Options: Marina

Alternative Mooring Notes: CYC member's vacant berths slips available, use visitor dock. Register with Port of Belling CYC member, port will bill us. http://www.cycbellingham.org



Club Information

Commodore

Alan Smith smithfam17@comcast.net 206-819-3417

Club Contact

Phone: contact phone: 253-219-3388 Email: info@fidalgoyachtclub.org

WEB page: https://www.fidalgoyachtclub.org

Club House

Hours: Sat. Bar night 5:00PM till 7:00PM CALL AHEAD

Comments: Clubhouse at Skyline---- 6046Sands Way, Anacortes, Wa. 2ND STORY

Local Area

Laundry: Yes

Restaurants: Grocery store and restaurants walking distance from marina.

Transportation: Local, buses are available. Check Marina office for locations

Local Marine Services

Name: Cap Sante Marina

Phone: 360-293-0694

Pump-Out: Yes

Fuel: Yes

Haul-Out: Yes

VHF Channel:

Chandlery: Yes

Other Information: Safeway across the main street. Lots of Restaurants nearby.

Moorage

Moorage is with: Marina

GPS: 48 ° 30.803' N 122 ° 36.280' W

Location: Assigned by the marina, First come first served, no reservations ahead. Pay the marina then send your request for reimbursement for the first night moorage to: Fidalgo Yacht Club PO Box 1838, attention: reciprocal mngr, Anacortes, WA98221 Or Go to our website and fill out the formonline and upload photos of membership card and paid receipt.

Dockage: Up to 50 feet LOA

Restricted Dates: Reciprocal moorage is not available from October 1 to April 30

Boater's Contact: emergency contact Jerome Robbins

Contact Phone: 253-219-3388

Reimbursement: Send a copy of the following to Fidalgo Yacht Club, att: Reciprocal mgr, PO Box 1838, Anacortes, WA 98221 *date, name, address, phone, email, vessel name, LOA *copy of current affiliate Yacht Club membership card *copy of your paid receipt from Cap Sante Marina OR Go to our club website and fill out the form online and upload photos of membership card and paid receipt.

Time Limit: 1 night/30 days (5/01 to 9/30) and no more than 2 nights/year.

Rafting: Not Allowed

Terms:

Facility Comments: All boating facilities are provided and maintained by Cap Sante Marina.

Power: 30A,50A

WiFi: No

Water on dock: Yes

Restrooms Yes

Showers: Yes

Alternative Mooring Options: Marina

Alternative Mooring Notes: Please note Reciprocal moorage is available May 1 through September 30. Reimbursement for LOA moorage only. Excluding electricity and taxes. Contact Cap Sante Marina for other available Guest Moorage.



Flounder Bay Yacht Club

2400 Skyline Way Anacortes, WA 98221 USA Region: Northern Inland Waters WA USA



Washington Park Burrows Island Alexander Beach Map data ©2018 Google

Club Information

Commodore

Mr. Tom Blackwood TRBlackwood@AOL.Com 2067697648

Club Contact

Phone: Go to www.FlounderBayYC.com and hit contact us. Webmaster will forward question to correct person.

Email: flounderbayyc@gmail.com

WEB page: https://www.FlounderBayYC.com

Club House

Hours: No scheduled hours. Access is via a locked gate, the access code to which is posted in the laundry room. During the Covid-19 pandemic, club house facilities closed to members or reciprocal guests. See web for current status.

Comments: Full galley, restroom, dining area, WiFi, TV, & gas BBQs. Social activities are planned the 2nd and 4th Sundays during summer at the Clubhouse. Reciprocal guests are invited. Current events are posted on the web site as is the Covid-19 status. Note that the marina restaurant has closed and the site is being redeveloped. Groceries and fresh sandwiches are available 2 blocks north.

Local Area

Laundry: Yes

Restaurants: General grocery store, OLD SALTS, a couple of blocks away.

Transportation: SKAT - transit bus two blocks away. Taxi service available to town. http://www.skagittransit.org/ Bus Service to SeaTac airport from "Old Salts" Grocery store

Local Marine Services

Name: Skyline/INorth Island Boat/Anacortes Electronics Phone: 360-293-2565

Pump-Out: Yes

Fuel: Yes

Haul-Out: Yes

VHF Channel: 16. Not monitored.

Chandlery: Yes

Other Information: Pump out at the fuel dock.

Moorage

Moorage is with: Yacht Club

GPS: 48° 29.476' N 122° 40.843' W

Location: In Skyline Marina across the fairway from the Marina Fuel Dock/Pump out station. (The Fidelgo Bay YC mooring slip is adjacent to the fuel dock.) Check-in courtesy dock near the ramp to the clubhouse.

Dockage: Member vacant slips only - 44' max length. (Occasionally a 50' slip may be available. Contact Dockmaster.)

Restricted Dates: none

Boater's Contact: Mr. Dick Farrell, Dock Master

Contact Phone: 360-941-5398

Reimbursement: First night \$5.00 and \$15.00 per day thereafter (including utilities). Put check or cash in box in Laundry Room.

Time Limit: 2 consecutive days unless approved otherwise by Dock Master.

Rafting: Not Allowed

Terms: After check-in, find vacant guest mooring slip listed in blue binder in laundry room. Have proof of \$300,000.00 liability and current yacht club membership card if requested by Dock Master. Club burgee must be flown at all times.

Facility Comments: Social activities are planned most Fridays in summer at the Clubhouse. Reciprocal guests are welcome. For COVID-19 updates see web site.

Power: 30A

WiFi: Yes

Water on dock: Yes

Restrooms Yes Showers: Yes

Alternative Mooring Options: None

Alternative Mooring Notes: Fidalgo Bay YC is across the fairway next to gas dock.



Orcas Island Yacht Club

P.O. Box 686 — 876 Deer Harbor Rd Eastsound, WA 98245 USA Region: Northern Inland Waters WA USA



Club Information

Commodore

Gloria Eppig gloria.eppig@gmail.com 972-951-6337

Club Contact

Phone: 360-376-5577 picnic shelter or Port Captain Email: Use contact form on WEB page...

WEB page: https://oiyc.org

Club House

Hours: Picnic shelter/clubhouse are open 24/7. Comments: Picnic shelter with BBQ, sink/clean-up area & local phone. The water in the bathroom is turned off in winter and the phone and WiFi are turned off until the end of April. The bathroom hallway will be under combination lock during the boating season and the combination will be in the kiosk.

Local Area

Laundry: No

Restaurants: The Kingfish at Westsound is near the OIYC dock. There are many other restaurants on the island.

Transportation: 360-376-7433 Shuttle & Rental Cars www.orcasislandshuttle.com 360-376-TAXI (8294) Orcas Island Taxi

Local Marine Services

Name: West Sound Marina

Phone: 360-376-2314

Pump-Out: Yes

Fuel: Yes

Haul-Out: Yes

VHF Channel: 16 monitored by West Sound Marina Chandlery: Yes

Other Information: West Sound is a full service marina to the east of the OIYC reciprocal dock.

Moorage

Moorage is with: Yacht Club

GPS: 48° 37.870' N 122° 57.595' W

Location: West Sound, Orcas Island. The OIYC dock is for use by members, their guests, and members of reciprocal clubs. Dock rules are posted. The Yellow Zone on the east side of the OIYC dock may be used by reciprocals when no OIYC or Sail Orcas members are present. Reciprocals must yield to any OIYC member. Rafting is expected.

Dockage: 200' - unattended. Fill west side and east side outside the yellow zone. 2 boats tied side-to-side is allowed. 3 or more boats tied side-to-side is not permitted. Please sterntie when dock is busy.

Restricted Dates: The entire dock is reserved for OIYC members for Opening Day (the second weekend in May) and for the round-the-County Race (the second weekend of November).

Boater's Contact: Scott Miller

Contact Phone: 360-376-3495 (home) 360-376-5577 (picnic shelter)

Time Limit: 2 days. The entire dock is reserved for Opening Day in May and for the Round-the-County race on the second weekend of November.

Rafting: Required

Terms: The dock is in front of the Picnic Shelter. There are no reservations. Tie up, then sign in at the dock box. Fly your burgee. Boats should be identified by an OIYC burgee, a reciprocal club burgee, or an OIYC member's name in a port.

Facility Comments: Picnic Shelter with local-only phone, big kitchen sinks, and bathrooms w showers. No garbage. No pet waste. "Pack it in, pack it out."

Power: None

WiFi: Yes

Water on dock: No

Restrooms Yes

Showers: Yes

Alternative Mooring Options: Anchorage, Marina

Alternative Mooring Notes: Anchorage, West Sound Marina, Day-use County Dock immediately adjacent to the west of the OIYC reciprocal dock.



Point Roberts Marina Resort 713 Simundson Drive

Point Roberts, WA 98281 USA

Region: Northern Inland Waters WA USA



Point Roberts Point Roberts Map data ©2018 Google

Club Information

Club Contact

Phone: 360-945-2255

Email: prmarina@pointrobertsmarina.com

WEB page:

https://http://www.pointrobertsmarina.com

Local Area

Laundry: Yes Restaurants: The Pier will open soon at the Marina.

Transportation:

Local Marine Services

Name:

Phone:

Pump-Out: Yes

Fuel: Yes

Haul-Out: No

VHF Channel: 66a; monitored only during office hours.

Chandlery: No

Other Information: Free pump-out- on the fuel dock and customs dock

Moorage

Moorage is with: Marina

GPS: 48° 58.436' N 123° 03.788' W

Location: Slip to be assigned on arrival; check in by contacting the office or at the fuel dock.

Dockage: Maximum dock size 100 feet; maximum boat length for full reciprocal rate is 70 feet (\$5.00 per night for 2 nights per year for the first 70 feet-additional feet charged at \$1.25 per foot).

Restricted Dates:

Boater's Contact:

Contact Phone: 360-945-2255

Time Limit: 2 nights per calendar year @ \$5.00 per night. Reservations required at least 48 hours in advance. Additional nights \$1.25 per foot per night. Membership card required; Vessels 70' and over, \$5.00 per night plus \$1.25 per foot for additional length.

Rafting: Not Allowed

Terms: Reservations required minimum-48 hours ahead of time. Clear US customs (360-945-5211) - then check in at the office. Request 30 or 50 amp power when reserving.

Facility Comments: Gated access to docks. showers, laundry. Snacks,licenses, bait/tackle, fuel dock, diesel, gas, propane, pump-outs, Breakwaters Bar and Grill open; Call for hours 360-945-2628.

Power: 30A,50A

WiFi: No

Water on dock: Yes

Restrooms Yes

Showers: Yes

Alternative Mooring Options: Marina

Alternative Mooring Notes: vessels should be prepared as they may be assigned a slip with 50 amp 125/250 power; adapters may not be available.



Point Roberts Yacht Club

P.O. Box 852 Point Roberts, WA 98281 USA Region: Northern Inland Waters WA USA

Map data ©2024 Google



Club Information

Commodore

Don Boyle

commodore@pointrobertsyachtclub.com

778-234-0480

Club Contact

Phone:

Email: pastcommodore@pointrobertsyachtclub.com WEB page: https://www.pointrobertsyachtclub.com

Local Area

Laundry: Yes

Restaurants: Customs and fuel docks (w/propane refills ashore of fuel dock) to starboard as entering basin. Grocery store near by (5 min. walk). Restaurant & pub, boatyard & chandlery are currently closed.

Transportation:

Local Marine Services

Name: Boatyard, Travel-lift, and Chandlery closed Phone:

Pump-Out: Yes

Fuel: Yes

Haul-Out: No

VHF Channel: 66A

Chandlery: No

Other Information: Free pump-outs on both fuel, and Customs docks. Full-service boat yard is changing ownership and currently closed. US customs (360-945-5211) dock on starboard as you enter marina.

Moorage

Point Roberts

Moorage is with: Marina

GPS: 48° 58.610' N 123° 04.090' W

Location: Marina Office on 2nd floor. Tues - Sat. 9 am - 5 pm with extended hours during the boating season.

Dockage: 2 boats max. - Contact marina at least 48 hours ahead to make reservations prior to visit.

Restricted Dates:

Boater's Contact:

Contact Phone: 360-945-2255 & 360-821-1924 (security, after hours)

Time Limit: 48 hours \$5/day - 2 days/year. Add'l nights \$1.25/ft./day. Privileged extended for two vessels at one time. Contact marina prior to arriving for reservation.

Rafting: Not Allowed

Terms: Upon arrival proceed to the fuel dock to check in, after first clearing customs (if necessary). Boats will receive packet at check-in w. maps, phone #, etc.

Facility Comments:

Power: 30A

WiFi: No

Water on dock: Yes

Restrooms Yes

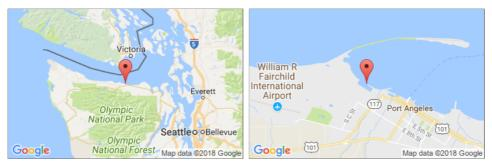
Showers: Yes

Alternative Mooring Options: None Alternative Mooring Notes:



Port Angeles Yacht Club

P.O. Box 692 — 1305 Marine Drive Port Angeles, WA 98362 USA Region: Olympic & Hood Canal WA USA



Club Information

Commodore

Chris Boyd info@payc.org <u>Club Contact</u> Phone: 360-457-4132 (Club House) Email: info@payc.org WEB page: https://www.payc.org

Club House Hours: Varies - Open most Friday evenings Comments:

Local Area

Laundry: Yes Restaurants: Cafe & others within walking distance Transportation: City Bus, Taxi, Uber

Local Marine Services

Name: Port Angeles Boat Yard Phone: 360-452-4444 Pump-Out: Yes Fuel: Yes Haul-Out: Yes VHF Channel: NONE - Marina office DOES NOT MONITOR VHF Chandlery: No Other Information: US Customs available on request. Call US CBP.

Moorage

Moorage is with: Marina

GPS: 48° 07.582' N 123° 27.155' W

Location: Port Angeles Boat Haven

Dockage: Slips to 50 feet and linear dock to 200 feet

Restricted Dates:

Boater's Contact: Harbormaster

Contact Phone: 360-457-4505

Reimbursement: To be reimbursed, please submit a copy of your bill showing payment to the Port of Port Angeles Boat Haven along with a copy of your current yacht club membership card. Please include a mailing address. PAYC will reimburse up to \$51.20 for overnight stay. Electrical power is not included and must be paid to the Port. E-mail to reciprocals@payc.org or mail to: PAYC, P.O. Box 692, Port Angeles, WA 98362

Time Limit: Reciprocal moorage limited to two (2) overnight stays per boat per calendar year and a maximum of two boats from the same club at a given time.

Rafting: Not Allowed

Terms: Harbormaster will assign guest moorage and guests pay at the marina office. PAYC will reimburse subject to the limits noted above. PAYC has no control over available slips. All reservations must be made through the Harbormaster. If PAYC member slips are vacant, Harbormaster may assign one of these slips for reciprocal moorage at no cost. Time limits still apply.

Facility Comments: Customs Dock - Call CBP

Power: 30A,50A WiFi: Yes Water on dock: Yes Restrooms Yes Showers: Yes

Alternative Mooring Options: Anchorage Alternative Mooring Notes:



Port Ludlow Yacht Club

P.O. Box 65338 — 55 Herron Rd. Port Ludlow, WA 98365-0338 USA Region: Olympic & Hood Canal WA USA



Club Information

Commodore Ken Emmes comcur1@plyc.com Club Contact Phone: Email: portcapt1@plyc.us

WEB page: https://www.plyc.us

TEB page. maps.//www.piye

Club House

Hours: Club House, the Wreck Room, is open Wednesday and Saturdays from 5 to 8pm. Bar is credit card only. Please come on up! PLYC is all volunteer, no full time or paid staff at club house.

Comments: The Wreck Room is club's land-based facility. Location is 55 Herron Rd. Port Ludlow, WA 98365 Contact the Wreck Room coordinator by email at: wreckrm1@plyc.us

Local Area

Laundry: Yes

Restaurants: The Inn at Port Ludlow's Fireside Room directly to the east for fine dining. A pizza place and El Mocajete Mexican restaurants are at the Village, about 0.6 miles to the west, an easy walk. Small market and coffee stand also located there.

Transportation: Jefferson Transit bus service runs on Oak Bay Rd., just above the marina several times a day.

Local Marine Services

Name: Phone: Pump-Out: Yes Fuel: Yes Haul-Out: No VHF Channel: 16 & 68 Chandlery: No

Other Information: free wifi @ the marina. The marina store has moderate variety of supplies. There are mobile marine repair services in the area and haul out 16 miles away in Port Townsend.

Moorage

Moorage is with: Marina

GPS: 47° 55.30' N 122° 41.10' W

Location: Inside east end of Dock A. 80' long reciprocal dock space is painted yellow.

Dockage: 80' total length dock with 60' max boat length. Please tie up allowing for other boats to use extra space.

Restricted Dates: May 11th and 12th 2024, PLYC's Opening Day Celebration The reciprocal dock space will be used by PLYC for its Opening Day Parade.

Boater's Contact: Marina Office

Contact Phone: 360-437-0513

Time Limit: 48 hours each 30-day period per boat with a cumulative limit of 5 days per year. Moorage is available on a first come first served basis.

Rafting: Not Allowed

Terms: The PLYC Reciprocal dock is managed by the Port Ludlow Marina. Check in at marina office - Inside of A Dock (first float, reciprocal space is painted yellow) at East End of marina. No reservations. Both 30A and 50A shore power is available for a charge.

Facility Comments: Store, light groceries and marine supplies, propane, souvenirs, book exchange. Use of BBQs require permission.

Power: 30A,50A

WiFi: Yes

Water on dock: Yes

Restrooms Yes

Showers: Yes

Alternative Mooring Options: Anchorage, Marina

Alternative Mooring Notes: Ludlow Bay is generally considered to be a very good anchorage.



Port Townsend Yacht Club

P.O. Box 75 — 2503 Washington Street Port Townsend, WA 98368 USA Region: Olympic & Hood Canal WA USA



Club Information

Commodore Eileen Baratuci tyeewendy@gmail.com 206 406-3433

Club Contact Phone: (425) 273-5256 for Rear Commodore Email: commodore@ptyc.net WEB page: https://ptyc.net

Club House

Hours: As desired by users or renters of facility **Comments:** Available for rental for groups up to 87 people.

Local Area

Laundry: Yes

Restaurants: Many restaurants, coffee shops, & Safeway supermarket nearby.

Transportation: Taxis & public transportation available to downtown area from Boat Haven.

Local Marine Services

Name: Port of Port Townsend Boat Haven-many contractors

Phone: Call marina

Pump-Out: Yes

Fuel: Yes

Haul-Out: Yes

VHF Channel: Boat Haven: Channel 66A

Chandlery: Yes

Other Information: Haul-out up to 300 tons. Numerous repair facilities on-site. Customs clearance is available by appointment and located in Point Hudson Marina NE side.

Moorage

Moorage is with: Yacht Club GPS: 48° 06.458' N 122° 46.417' W

Location: Boat Haven: Commercial Basin South West of Port Townsend-Keystone ferry dock. Enter between rock breakwater & piling wave-break. LON: 122deg 46'26.68" LAT: 48deg 6'25.87"

Dockage: 50' max.

Restricted Dates: contact harbormaster for slip assignment

Boater's Contact: Harbormaster Port of Port Townsend

Contact Phone: 360-385-2355 / 800-228-2803

Reimbursement: None needed

Time Limit: 1 night/month

Rafting: Not Allowed

Terms: Boat Haven Office 800' left of boat launch ramp. Boaters are responsible to pay for their own electricity (\$10/night). 12 noon checkout.

Facility Comments: Customs clearance by appointment.

Power: 30A

WiFi: Yes

Water on dock: Yes

Restrooms Yes

Showers: Yes

Alternative Mooring Options: None

Alternative Mooring Notes: Port Townsend Yacht Club slip number C41 is designated for reciprocals as of January 2022. Robert Bergstrom Reciprocal Manager, January 2022





Sequim Bay Yacht Club

P.O. Box 1261 — 2577 W Sequim Bay Rd. Sequim, WA 98382 USA Region: Olympic & Hood Canal WA USA



Club Information

Commodore

Lisa O'Keefe

lok@att.net

Club Contact

Phone:

Email:

WEB page: https://www.sequimbayyachtclub.org

Club House

Hours: SBYC holds its general meetings in the main building of the John Wayne Marina second Wednesday of the month. Exception: No meetings July and August.

Comments: SBYC uses main building of John Wayne Marina for meetings. Happy Hour (5-7pm) "usually" on 3rd or 4th Friday of each month in the club room. Visitors welcome.

Local Area

Laundry: Yes

Restaurants: Dockside Grill at the marina is open for lunch & early dinner (360-683-7510). Sequim has restaurants, groceries, liquor, etc.

Transportation: Sun Taxi (360) 681-4090 / (360) 912-5666 to town of Sequim approx. 3 miles from marina.

Local Marine Services

Name: West Bay Boat, 1451 W Sequim Bay Rd. (1.2 miles) Phone: (360) 683-4066 Pump-Out: Yes Fuel: Yes Haul-Out: No

VHF Channel: Not monitored

Chandlery: No

Other Information:

Moorage

Moorage is with: Marina

GPS: 48° 03.881' N 123° 02.417' W

Location: West of Protection Island - 2 rigid navigation aids (one entrance light #2 and one entrance daybeacon #4, both with red triangular dayboards) mark the entrance to channel into Sequim Bay. Do not cut between these markers. In December 2015 the coast guard replaced the floating buoys with the rigid more visible daybeacons/dayboards. See 'Linked Page'.

Dockage: Vacated member slips on first come, first served basis. Check in with Harbormaster for availability. After hours listing of available SBYC slips is posted at bottom stairs near Harbormaster's office.

Restricted Dates: None

Boater's Contact: Harbormaster Shale Shore

Contact Phone: (360) 417-3440

Time Limit: 1 day/month

Rafting: Not Allowed

Terms: After hours sign-up sheets and emergency numbers are available outside Harbormaster's office. Dock access is secured 5pm-8am. An access card is available from Harbormaster's office (8am-5pm) or call (360) 460-7623.

Facility Comments: Restrooms open 8am-10pm. There is a convenience store across the street. SBYC brochure available from Harbormaster.

Power: 30A

WiFi: Yes

Water on dock: Yes

Restrooms Yes

Showers: Yes

Alternative Mooring Options: Mooring Balls, Anchorage

Alternative Mooring Notes: Anchorage available south of Pitship Pt. Mooring Balls are available at Sequim Bay State Park, south of marina. Shallow draft boats can use State Park dock. State Park fees apply for buoys and dock use.



Navy Yacht Club - Everett

P.O. Box 12217 — Meets in Everett at Knights of Columbus Hall Everett, WA 98206-2217 USA Region: Whidbey & Everett WA USA



Club Information

Commodore

Tripp Hardy tripphardy@earthlink.net (619) 788-6536

Club Contact Phone: N/A Email: dalemoses@aol.com WEB page:

https://www.navyyachtclubeverett.com

Local Area

Laundry: No

Restaurants: Multiple restaurants within walking distance of marina.

Transportation: Everett Transit bus stops at Marina on West Marine View Drive.

Local Marine Services

Name: Port of Everett Phone: 425-259-6001 Pump-Out: Yes Fuel: Yes Haul-Out: Yes VHF Channel: 68 Chandlery: Yes Other Information: Marine supplies and

Other Information: Marine supplies and maintenance facilities readily available.

Moorage

Moorage is with: Marina GPS: 48° 0.01'N 122° 13.4'W Location: North Marina (12th St.) on North J Dock, slip #31 only

Dockage: One boat/night. 50' max length. Limit of ten boats/month.

Restricted Dates: None

Boater's Contact: Marina Office

Contact Phone: 425-259-6001

Reimbursement: Not applicable

Time Limit: One night per month, first come - first served

Rafting: Not Allowed

Terms: Be watchful for river current. 50' max. length.

Facility Comments: Electricity is free for reciprocal guests!

Power: 30A,50A

WiFi: No

Water on dock: Yes

Restrooms Yes

Showers: No

Alternative Mooring Options: None

Alternative Mooring Notes: Two other yacht clubs also have reciprocals at Everett Marina (Mukilteo YC & Milltown Sailling Association). Everett YC has its own reciprocal dock in the old marina.



Oak Harbor Yacht Club

P.O. Box 121 — 1301 SE Catalina Drive Oak Harbor, WA 98277 USA Region: Whidbey & Everett WA USA



Club Information

Commodore

Cedric NIIRO

theyachtclub@comcast.net

Club Contact

Phone: 360-675-1314

Email: info@ohyc.org

WEB page: https://www.ohyc.org

Club House

Hours: Will open upon request for groups of 10+ Open to Thursday and Friday 5:30pm to 10:00pm with Hamburgers, Cheeseburgers Bacon Cheeseburgers and Brats. Call 360-675-1314 for Reservations Comments:

Local Area

Laundry: Yes

Restaurants: No; closest grocery 1 mile, downtown area about 1/2 mile; free transit on Island Transit bus, call for service to marina.

Transportation: Island County Transit (free bus service three blocks from marina office), taxi serie available

Local Marine Services

Name: Oak Harbor Marina

Phone: (360) 279-4575

Pump-Out: Yes

Fuel: Yes

Haul-Out: Yes

VHF Channel: 16

Chandlery: No

Other Information: During business hours call 360.279.4575 to check in with the marina office, for security codes to the gate, restrooms, dumpster, and Wi-Fi. After business hours check in with the marina host at 360.914.7177.

Moorage

Moorage is with: Marina GPS: 48° 17.201' N 122° 38.020' W

Location: When approaching Oak Harbor, NW of #2 red buoy, there are several rocks that are covered at high tide. Don't cut the buoy short. Stay in the channel.

Dockage: Slip F-1 at the north end (left) of the breakwater. 2 day limit, 40 foot slip, 45 foot overall max.

Restricted Dates:

Boater's Contact: Harbor Master Chris Sublet

Contact Phone: 360-279-4575

Time Limit: 2 days

Rafting: Not Allowed

Terms: OHYC and the City of Oak Harbor Marina have instituted new reciprocal procedures. The Yacht Club has a year long lease for Slip F-1. It is the northern most 40' slip on the outer float (breakwater), (45' max overall boat length). First come, first served. Please complete the registration form in the box adjacent to the F-1 power outlet. Take a short walk off the dock, left through Catalina Park to deposit the envelope in a clearly labeled Reciprocal Box downstairs outside our Clubhouse. Free moorage, \$5.00 per night for shore power. Fly your Burgee! 2 days maximum. Enjoy Oak Harbor!

Facility Comments: During business hours call 360.279.4575 to check in with the marina office, for security codes After business hours check in with the marina host at 360.914.7177.

Power: 30A

WiFi: Yes

Water on dock: Yes

Restrooms Yes

Showers: Yes

Alternative Mooring Options: Anchorage



Swinomish Yacht Club

P.O. Box 602 — 310 North 1st Street La Conner, WA 98257 USA Region: Whidbey & Everett WA USA



Club Information

Commodore

Jerry Carr ahoy@cruisesyc.com 360-770-8641

Club Contact

Phone: 360-466-4902

Email: ahoy@cruisesyc.org

WEB page: https://http://www.cruisesyc.org

Club House

Hours: Special Swinomish Yacht Club Events or Private Party Event Rental Only. No daily hours. Comments: Located in the picturesque town of LaConner, WA, the clubhouse is an excellent venue for weddings/receptions, business luncheons, reunions, meetings, or any large gathering

Local Area

Laundry: Yes

Restaurants: Many restaurants, shops, galleries, boutiques, & museums in La Conner.

Transportation: La Conner within walking distance.

Local Marine Services

Name:

Phone:

Pump-Out: Yes

Fuel: Yes

Haul-Out: Yes

VHF Channel: 66A

Chandlery: Yes

Other Information: Numerous boating services available.

Moorage

Moorage is with: Marina

GPS: 48° 23.714' N 122° 29.790' W

Location: Reciprocal dock is inside La Conner Marina's South Basin visitors' dock - West side of dock. Enter marina just S of fuel dock & turn S.

Dockage: 110' of dock - no restriction on boat length. Use caution and be courteous if you are over 50' please.

Restricted Dates:

Boater's Contact: Dock Master Brent Malone on "Fish Tales"

Contact Phone: 360-466-7418 / 360-466-3118

Reimbursement: none

Time Limit: 1st night is \$5. Pay 2nd night at port rate, see our info sheet at the dock. Approx \$.50 per foot. (subject to update and season) First come, first served.

Rafting: Not Allowed

Terms: **Swift Current at Dock** /Register at head dock inside gate. You must fly your yacht clubs burgee, and you must have a valid reciprocal yacht club membership card

Facility Comments: Garbage & recycling on site. WiFi Internet is provide by the La Conner marina at no charge.

Power: 30A

WiFi: Yes

Water on dock: Yes

Restrooms Yes

Showers: Yes

Alternative Mooring Options: Marina

Alternative Mooring Notes: Paid guest moorage is also available at marina if reciprocal moorage is full. Reciprocal clubs are at a reduced rate. You must notify the Port when paying.



Kingston Cove Yacht Club

P.O. Box 81 — 25864 Washington Blvd. Kingston, WA 98346-081 USA Region: Puget Sound North WA USA



Club Information

Commodore Rita Osborn Club Contact Phone: 360-297-3371 Email: info@kcyc.org WEB page: https://http://kcyc.org

Club House

Hours: Friday 6 - 9 pm. Happy Hour

Comments: The KCYC clubhouse is available for rental. The address is 25915 Washington Boulevard NE, Kingston, WA. Inquiries regarding clubhouse rental should be directed to the KCYC property rental manager Karen Viereck at 425-512-6229 or e-mail at KCYCRental@gmail.com . Office Hours are 9:00 AM to 5:00 PM. The clubhouse main room is 750 sq. ft. of carpeted space plus a 280 sq. ft. hardwood dance floor. There is a complete commercial kitchen available along with a separate full bar area and restroom facilities. The clubhouse has a maximum rated capacity of up to 85 people depending on the usage and arrangement desired. Outside the clubhouse is an 580 sq. ft. deck with a wide open view of the Port of Kingston and surrounding area. The deck is furnished with four glass tables, 20 chars and several umbrellas.

Local Area

Laundry: Yes

Restaurants: Yes

Transportation: 2 Electric Cars available for guests at Port of Kingston.

Local Marine Services

Name: Port of Kingston Phone: 360-297-3545 Pump-Out: Yes Fuel: Yes Haul-Out: No VHF Channel: 65 Chandlery: No Other Information: Electric Car available for checkout

Moorage

Moorage is with: Marina

GPS: 47° 47.50' N 122° 29.70' W

Location: The Port of Kingston will dynamically assign slips as they are available to members of bona fide yacht clubs that have an established reciprocal relation with the Kingston Cove Yacht Club.

Dockage: Dynamically assigned depending on the size of the boat.

Restricted Dates:

Boater's Contact: Harbormaster / Ray Carpenter

Contact Phone: (360) 297-3545

Time Limit: First night \$5.00; Subsequent nights \$5.00 Plus \$.50/ft for up to 3 consecutive nights. \$5.00 charge for Electric.

Rafting: Not Allowed

Terms: All reciprocal boaters must contact the Port of Kingston at 360-297-3545 and request reciprocal moorage. If available, the Port will assign you to a reciprocal silp dependent on boat size and availability. Current membership card from their yacht club must be shown to Port personnel. All boaters must complete a registration envelope located in Port Office. All reciprocal boaters are subject to the Port of Kingston rules & regulations regarding guest dock visitors. There is a \$5.00 per day dock charge for all boats, all days, and an additional \$5.00 per day dock charge for all boats, all days, and an additional \$5.00 per day dock charge for all boats, all days, and an additional \$5.00 per day dock charge for all boats, all days, and an additional \$5.00 per day dock charge for all boats, all days, and an additional \$5.00 per day dock charge for all boats, all days, and an additional \$5.00 per day dock charge for all boats. Each boater will be limited to two visits in an eight week period. Personal checks are authorized and should be made payable to: Kingston Cove Yacht Club All boaters must fly their reciprocal home club burgee during their stav.

Facility Comments: There are also, Free of charge, Electric vehicles available from the Port of Kingston for local transportation.

Power: 30A

WiFi: Yes

Water on dock: Yes

Restrooms Yes

Showers: Yes

Alternative Mooring Options: Mooring Balls, Anchorage, Marina

Alternative Mooring Notes: Mooring buoys available North of ferry dock Anchorage available in Appletree Cove. Guest docks at Port of Kingston.



Port Madison Yacht Club

P.O. Box 10002 Bainbridge Island , WA 98110 USA Region: Puget Sound North WA USA



Club Information

Commodore

Barbara Belt

Club Contact

Phone: 206-842-8826 phone available in clubhouse for local use

Email: info@portmadisonyc.org

WEB page: https://portmadisonyc.org

Club House

Hours: Comments: Kitchen & deck with BBQ

Local Area

Laundry: No Restaurants: No restaurants or stores near. Transportation: Local bus service during commuter hours - Kitsap transit.

Local Marine Services

Name: Phone: Pump-Out: No Fuel: No Haul-Out: No VHF Channel: None monitored Chandlery: No Other Information:

Moorage

Moorage is with: Yacht Club

GPS: 47° 42.034' N 122° 31.744' W

Location: Port Madison on N end of Bainbridge Island Halfway into the bay west of Seattle YC outstation. Watch depth at low tide.

Dockage: 70' guest dock. 110 volt power for use only while boat occupied.

Restricted Dates:

Boater's Contact: Langley Gace

Contact Phone: 206-947-1483 - Club yearbook in registration box

Time Limit: 2 consecutive days. No reservations. Tie up and sign guest book.

Rafting: Allowed

Terms: To approach guest dock pass around the west end of their docks to the long dock on the inside of the finger piers.

Facility Comments: 110 Volt power not for overnight usage - used for hand tools only.

Power: 15A

WiFi: No

Water on dock: Yes

Restrooms Yes

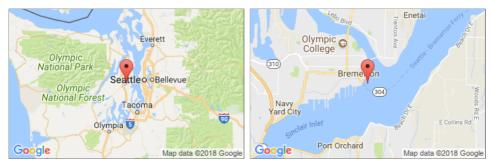
Showers: No

Alternative Mooring Options: Anchorage



Roche Harbor Yacht Club

7001 Seaview Ave. NW, Suite 160-446 Seattle, WA 98117 USA Region: Puget Sound North WA USA



Club Information

Commodore

Ken Hammerquist commodore@rhyc.org 206-484-7072

Club Contact Phone: 503 703 1079 Email: rearcommodore@rhyc.org WEB page: https://www.rhyc.org

Local Area

Laundry: Yes

Restaurants: Short walk to restaurants, many other shops & 24-hr. banking. Waterfront Park has festivals, events, music. Naval museum near.

Transportation: Buses near. Next to ferry terminal to Seattle & Port Orchard.

Local Marine Services

Name: Phone: Pump-Out: Yes Fuel: Yes Haul-Out: No VHF Channel: 66A Chandlery: No Other Information:

Moorage

Moorage is with: Marina

GPS: 47° 33.688' N 122° 37.348' W

Location: Check in at the Port of Bremerton Harbormaster's office & request RHYC reciprocal moorage.

Dockage: 60 ft of dock space for up to 2 boats max. per night paid by RHYC. Marina accepts boats over 60 ft, owner/user responsible for extra costs.

Restricted Dates:

Boater's Contact: Harbormaster

Contact Phone: 360-373-1035 / 1-800-547-3661 (after hours)

Time Limit: Each boat max. stay is 2 night's per calendar month. Maximum of 2 boats per night with combined max. moorage paid of 60 ft. First come first served.

Rafting: Not Allowed

Terms: Harbormaster will collect for power & extras.

Facility Comments: Restrooms etc next to harbormaster's office. Wi Fi available

Power: 30A,50A

WiFi: Yes

Water on dock: Yes

Restrooms Yes

Showers: Yes

Alternative Mooring Options: Marina



Sinclair Inlet Yacht Club

P.O. Box 1197 Port Orchard, WA 98366 USA Region: Puget Sound North WA USA



Club Information

Commodore

Rhonda Jungquist sinclairinletyachtclub@gmail.com 360-602-1137

<u>Club Contact</u> Phone: 360-602-1137 Email: sinclairinletyachtclub@gmail.com WEB page: <u>https://sinclairinletyachtclub.org</u>

Local Area

Laundry: Yes

Restaurants: Several restaurants, shops, groceries, movies, library, US Post Office and and other businesses are located near the marina in downtown Port Orchard.

Transportation: Public bus service at dock side along with, foot ferry service to Bremerton/Washington State Ferry (to/from Seattle) and taxi service.

Local Marine Services

Name: Phone: Pump-Out: Yes Fuel: Yes Haul-Out: Yes VHF Channel: VHF 66A Chandlery: Yes Other Information: Fuel and Pump Out is

available at the marina. Full service repair yards are located near by.

Moorage

Moorage is with: Marina

GPS: 47° 32.69 N 122° 38.37 W

Location: Port Orchard Marina

Dockage: See Moorage Details below:

Restricted Dates:

Boater's Contact: Marine Office

Contact Phone: 360-876-5535 (After Hours 1-800-547-3661)

Time Limit: 24 consecutive hours, once in a 60-day period. Up to 3 boats from the same yacht club will be granted reciprocal moorage in any 24 consecutive hours. No more than 6 boats will be granted reciprocal moorage in any 24 consecutive hours. No more than 10 boats will be granted reciprocal moorage in any month.

Rafting: Not Allowed

Terms: Port Orchard Marina Guest Moorage includes both sides of Dock G 40ft slips and 1500 feet dock space inside East & North breakwater docks or outside breakwater docks see marina layout map.

Facility Comments: Check Port Orchard Marina webpage for updated local information regarding waterfront festivals and other events

Power: 30A,50A WiFi: Yes

Water on dock: Yes

Restrooms Yes

Showers: Yes

Alternative Mooring Options: Marina



Corinthian Yacht Club of Tacoma

Region: Puget Sound South WA USA

5624 Marine View Drive Tacoma, WA 98422 USA



Club Information

Commodore Jeremy Bush commodore@cyct.com Club Contact Phone: Email: rearcommodore@cyct.com WEB page: https://www.cyct.com

Local Area

Laundry: Yes Restaurants: Lots of shops, restaurants, taverns, museums, etc near. Transportation: Trolly & buses.

Local Marine Services

Name: Phone: Pump-Out: Yes Fuel: Yes Haul-Out: Yes VHF Channel: 78 Chandlery: No Other Information:

Moorage

Moorage is with: Marina GPS: 47° 14.772' N 122° 25.951' W

Location: on the Foss Waterway in downtown Tacoma - Dock Street Marina - all way down on west (In front of the Glass Museum).

Dockage: Max 2 boats reciprocal .

Restricted Dates:

Boater's Contact: marina office / after hours

Contact Phone: 253-572-2524 / 253-250-1906

Time Limit: Up to 1 night/month and 2 nights/calendar year. Reciprocal limited to 2 slips/night. Make your reservations with marina or First Come First Served.

Rafting: Not Allowed

Terms: Pay marina & get reimbursed up to 50 ft in length. Submit paid receipt with copy of yacht club membership to CYCT Tacoma at 5624 Marine View Drive, Tacoma, WA 98422. Power not reimbursed.

Facility Comments: Broadband Xpress at dock.

Power: None, 30A, 50A

WiFi: Yes

Water on dock: Yes

Restrooms Yes

Showers: Yes

Alternative Mooring Options: None



Day Island Yacht Club

PO Box 65926 — 2120 91st Ave West University Place, WA 98464 USA Region: Puget Sound South WA USA



Club Information

Commodore

Stanley Schmidtke commodore@dayislandyc.org 253-381-2995

Club Contact

Phone: 253-565-3777 Email: info@dayislandyc.org WEB page: https://www.dayislandyc.org

Club House

Hours:

Comments: Light House Lounge w. pool + games tables, large screen TV w DVD player, & book exchange. Covered picnic tables on the spacious deck with view of The Tacoma Narrows and the Tacoma Narrows Bridge.

Local Area

Laundry: No

Restaurants: NEW restaurant "Dock 19' good food just 1 Block North to Narrows Marina. New Brewery and Tap Room North West Brewery at same location. Steamer's (seafood) & Titlow Beach Tavern approx 1/4 mile walk.Great Golfing at Chambers Bay Links a short taxi ride away.

Transportation: Short bus/taxi ride or 1 1/2 mile walk to major shopping center w grocery + drug stores, theater, bowling, restaurants + laundry facilities. Bus/Taxi schedules avail at head of pier in phone booth.

Local Marine Services

Name: Aaron's Marine Service Phone: 253-564-1644 Pump-Out: Yes Fuel: No Haul-Out: No

VHF Channel: Not Monitored

Chandlery: Yes

Other Information: Fishing supplies + other marine maintenance and services within walking distance.

Moorage

Moorage is with: Yacht Club GPS: 47° 14.301' N 122° 33.662' W

Location: 1 mile S of Narrows Bridge. Entrance restricted until there is a + 4 foot tide. Stay in channel to West side. There is a water depth marker on the East side of the basin as you enter the Day Island Lagoon. Keep it to your Port side on entry by the boathouses. Then keep the 3 green day marks to port on entry to the recip dock.

Dockage: 120' total - max 4 boats

Restricted Dates:

Boater's Contact: Caretaker Dale Moss

Contact Phone: 509-304-8812 (cell) or 253-564-7357 (home)

Reimbursement: None Required

Time Limit: 2 nights / month / year

Rafting: Allowed

Terms: Tie up and contact Caretaker Dale located in Apartment on the Ground Floor of the Club House,to sign in. Both 20A and 30A shorepower available. Yellow line on dock indicates low water at Low Tide. Pump Out station available on dock.

Facility Comments: Gate/Clubhouse card \$10 deposit. Register withCaretaker - also get code to bathroom and Showers, both of which are located in Clubhouse basement. Information on Wi Fi access. Fresh water washdown. Tid

Power: 20A,30A

WiFi: Yes

Water on dock: Yes

Restrooms Yes

Showers: Yes

Alternative Mooring Options: None



Des Moines Yacht Club

P.O. Box 13004 — 22737 Marine View Drive S. Des Moines, WA 98198-1001 USA



Region: Puget Sound South WA USA



Club Information

Commodore

Debbie Minniti debbie.minniti@comcast.net 253-905-6237

Club Contact Phone: 206-878-7220

Email: vicecommodore@desmoinesyachtclub.com

WEB page: https://www.desmoinesyachtclub.com

Club House Hours: 8:00am to 10:00pm Comments: Lounge w kitchenette available

Local Area

Laundry: Yes Restaurants: Yes Transportation:

Local Marine Services

Name: CSR Marine Phone: 206-878-4414 Pump-Out: Yes Fuel: Yes Haul-Out: Yes VHF Channel: Chandlery: No Other Information: Club Docks located in the Des Moines Marina -South

Moorage

Moorage is with: Yacht Club

GPS: 47° 23.811' N 122°19.810' W

Location: East shore of East Passage -

Dockage: 100' w. 50' max. length + 14' width. First come first served.

Restricted Dates: Closed to reciprocal thanksgiving through Jan 1, May 10 -May 12, July 4 - July 6

Boater's Contact: Club Steward (moble Home behind club) Jeff & Vonda Jackson

Contact Phone: 253 941 7236

Time Limit: 48 hours - Max 3 boats/YC. Max beam 14', Closed to reciprocal Thanksgiving through Jan. 1st. May 10 - May 12, July 4 - July 6

Rafting: Not Allowed

Terms: Green-striped area - South side + West end of "A" dock. Not open to visitors on Memorial Day, July 4th, Labor Day. Power \$5.00/day

Facility Comments: Call club steward for lockbox combination for key. Lockbox isto the right of the dock ramp.

Power: 30A

WiFi: Yes

Water on dock: Yes

Restrooms Yes

Showers: Yes

Alternative Mooring Options: None

Alternative Mooring Notes: Des Moines Marina



Fircrest Yacht Club

P.O. Box 1972 Tacoma, WA 98401 USA

Region: Puget Sound South WA USA



Club Information

Commodore

Keith McNeil keithandlizbeth@comcast.net 2067942558

Club Contact Phone: Email: info@fircrestyc.org WEB page: https://www.fircrestyc.org

Local Area

Laundry: Yes

Restaurants: Anthony's Home Port Restaurant within walking distance. Groceries 1 mile by bus/ Pt. Defiance Zoo, Aquarium, & antique shops within walking distance.

Transportation: Tacoma Transit Bus; WA State Ferry to Vashon Island is nearby

Local Marine Services

Name: Breakwater Marina Phone: 253-752-6663 Pump-Out: Yes Fuel: No Haul-Out: No VHF Channel: Not Required Chandlery: Yes

Other Information: This is a full service marina. Repair service available at marina.

Moorage

Moorage is with: Marina GPS: 47° 18.30' N 122° 30.69' W

Location: At Breakwater Marina in Tacoma Yacht Club Basin at Point Defiance.

Dockage: 55' max length.

Restricted Dates: None - Based upon availability

Boater's Contact: Any Staff at Marina can handle reciprocals

Contact Phone: 253-752-6663

Reimbursement: Marina to submit invoice to Commodore for review and approval who will then submit to Treasurer for payment.

Time Limit: 2 Nights every 30 days, electricity is extra

Rafting: Not Allowed

Terms: Reservation recommended.

Facility Comments: Full Service Marina

Power: 20A

WiFi: Yes

Water on dock: Yes

Restrooms Yes

Showers: Yes

Alternative Mooring Options: Marina

Alternative Mooring Notes: Foss Harbor Marina is also reciprocal marina nearby. Fuel, market, watercraft rental, full amenities. Call 253.272-4404.



Olympia Yacht Club

201 Simmons St NW — 201 Simmons St NW Olympia, WA 98501 USA Region: Puget Sound South WA USA



Club Information

Commodore

Lenora Tanaka commodore@theolympiayachtclub.com 360 942 8783

Club Contact

Phone: 253 655 7024

Email: support@theolympiayachtclub.com

WEB page: https://www.theolympiayachtclub.com/

<u>Club House</u> Hours: Comments:

Local Area

Laundry: No

Restaurants: Groceries at head of OYC dock. Hardware, many restaurants, shops, and the State Capitol are within walking distance.

Transportation: Excellent public transit.

Local Marine Services

Name: Port of Olympia Swantown Boatworks Phone: 360-528-8049

Pump-Out: Yes

Fuel: Yes

Haul-Out: Yes

VHF Channel:

Chandlery: Yes

Other Information: Swantown has haulout to 77 tons and several marine repair businesses. Pumpout is across from OYC at Percival Landing.

The nearest fuel is at Swantown Marina 360-528-8049 Diesel and Gasoline

Moorage

Moorage is with: Yacht Club

GPS: 47° 02.867' N 122° 54.352' W

Location: OYC is at the extreme south end of Budd Inlet. Guest dock is the most northwesterly 600 dock. Rafting of up to three boats is permitted.

Dockage: Reciprocal moorage is now located on the outer most pier 600 dock. Three boat rafting is allowed. Pre-register at https://form.123formbuilder.com/form-

6474523/reciprocal-moorage-request

Restricted Dates: The guest dock is restricted to OYC boats only the first Friday after Labor Day.

Boater's Contact: Ron Vukonich Reciprocal Chair

Contact Phone: 206 909 4804

Reimbursement: N/A

Time Limit: 48 hours complimentary moorage, limit of five days in any 30-day period. First come-first served.

Rafting: Allowed

Terms: Moorage after 48 hrs: \$.50/ft per day.

Facility Comments: Ice (\$1/bag), Shower (\$1), Garbage (NE corner of parking lot; code 253). Parking limited to one car per boat.

Power: 30A

WiFi: Yes

Water on dock: Yes

Restrooms Yes

Showers: Yes

Alternative Mooring Options: Marina

Alternative Mooring Notes: Public moorage at Port of Olympia Swantown

Marina(www.swantownmarina.com) and City of Olympia Percival Landing (http://olympiawa.gov/cityservices/parks/percival-landing.aspx)



Oro Bay Yacht Club

13312 Agate Beach Road Anderson Island, WA 98303 USA Region: Puget Sound South WA USA



Club Information

Commodore Rob Tate Club Contact Phone: 253-278-6290 Cmdr Rob Tate Email: WEB page: https://http://orobayyc.org

Local Area

Laundry: No Restaurants: No Transportation: No

Local Marine Services

Name: Zittles or Narrows Marina Phone: Pump-Out: No Fuel: No Haul-Out: No VHF Channel: Chandlery: No Other Information:

Moorage

Moorage is with: Marina

GPS: 47° 08.165' N 122° 42.124' W

Location: Oro Bay on Anderson Island. Nisqually between McNeil Isl. & river delta. Enter between Cole & Lyle Pts. Follow buoys to Inner Bay. Channel quite shallow at low tides.

Dockage: 55 ft. w. shed at west end. Vessels up to 12' beam. Tie up parallel to N side of dock.

Restricted Dates:

Boater's Contact: Brandon Cole

Contact Phone:

Time Limit: 48 hours / month

Rafting: Not Allowed

Terms: Register at dock box.

Facility Comments: 'His & Hers' Portapotties. Phone w. local directory. Fresh water made by reverse osmosis -- do not wash boats with it. Great views of Mt. Ranier.

Power: 30A

WiFi: No

Water on dock: Yes

Restrooms Yes

Showers: No

Alternative Mooring Options: Anchorage

Alternative Mooring Notes: Anchorage not good when strong SW winds

Shelton Yacht Club



Mailing: P.O. Box 2270 — Physical location: 701 E.Pine

St.

Shelton, WA 98584 USA



Club Information

Commodore

Terry Mehl Thorval@yahoo.com 253-334-0073

Club Contact

Phone: 360-426-9476 Email: SYC@SheltonYachtClub.com WEB page: https://www.SheltonYachtClub.com

Club House

Hours: As needed Comments: Call in advance if you want to use the clubhouse. Call Per Nilsen at 360-229-6718 to reserve.

Local Area

Laundry: No

Restaurants: Downtown Shelton is approx 6 blocks away.

Transportation: Local Mason County Transit Bus Service

Local Marine Services

Name: Shelton Yacht Club Phone: 360-426-9476 Pump-Out: Yes Fuel: No Haul-Out: No VHF Channel: None Chandlery: No

Other Information: Haul Out Railway is restricted to Shelton Yacht Club Members only....

Moorage

Moorage is with: Yacht Club

GPS: 47° 12.835' N 123° 5.096' W

Location: Hammersley Inlet is 8 mi long with currents up to 5 kn. With proper planning, a depth sounder, & care, it can be navigated without incident. Mariners are advised to create a route, and stick to it.

Dockage: GUEST DOCK IS 113 FEET LONG AND IS TWO SIDED ALLOWING FOR 180 FEET OF MOORAGE. HOLDING TANK PUMP OUT TAKES UP 40 FEET.

Restricted Dates: None

Boater's Contact: George Daly

Contact Phone: 360-580-1708

Reimbursement: None

Time Limit: 48 hours - Limited to one visit every 30 days

Rafting: Required

Terms: Self-registration at head of dock. There is a \$5.00 charge per night paid to The Port of Shelton. Three Power Pedestals are equipped with six 30 amp outlets. Electricity is free.

Facility Comments: We have a large area on the pier for visiting yacht club functions. Visit us and enjoy the Mason County Oysterfest on the first weekend of October every year!

Power: 30A

WiFi: Yes

Water on dock: Yes

Restrooms Yes

Showers: No

Alternative Mooring Options: None

Alternative Mooring Notes:

Region: Puget Sound South

WA USA



Three Tree Point Yacht Club

P.O. Box 98700 Des Moines, WA 98198 USA Region: Puget Sound South WA USA



Club Information

Commodore

Alan Riley alanrileyx@comcast.net 425-306-8540

Club Contact Phone: 360-402-0312 Email: WEB page: https://www.ttpyc.org

Local Area

Laundry: No

Restaurants: Shore-side restaurants & shops within walking distance.

Transportation: Metro Bus and Taxi Services

Local Marine Services

Name: CSR Des Moines Phone: 206 878-4414 Pump-Out: Yes Fuel: Yes Haul-Out: Yes VHF Channel: Chandlery: Yes Other Information: CSR privately-operated boat repair yard can handle virtually all of yo

boat repair yard can handle virtually all of your maintenance and repair needs.

Moorage

Moorage is with: Marina

GPS: 47° 24.092' N 122° 19.893' W

Location: Radio and phone calls and other communications should be to the Des Moines Marina.

Dockage: Max. 2 slips/night. FCFS.

Restricted Dates:

Boater's Contact: Marina manager

Contact Phone: 206-824-5700

Reimbursement: To receive a reimbursement check, send a copy of the mooring receipt and club affiliation card, along with name and address to: TTPYC Treasurer PO BOX 98700 Des Moines WA 98198

Time Limit: 1 nights, 1 time/30 days, up to 3 nights a year. First two request per night. Moorage reimbursement only - Pay other fees & utility charges.

Rafting: Allowed

Terms: P&GR - mail to TTPYC Attn: Treasurer

Facility Comments: Cable Television available.

Power: 30A

WiFi: Yes

Water on dock: Yes

Restrooms Yes

Showers: Yes

Alternative Mooring Options: None, Marina



Totem Yacht Club

Region: Puget Sound South WA USA

5045 North Highland — Corner N 51st St; One block East of N Pearl St; Tacoma, WA 98407 USA





Club Information

Commodore

Rick Demere rdemere@hotmail.com 253-232-4228

Club Contact Phone: 253 759 9062 Email: totemyachtclub@gmail.com

WEB page: https://www.totemyachtclub.com

Club House

Hours: Open for general meetings and social activities.

Comments: Not at reciprocal moorage location. General meetings are the first Tuesday at 7:30pm. Guests are welcome! Clubhouse is availablefor rental (see website).

Local Area

Laundry: Yes

Restaurants: Upscale & casual dining, shops, walking esplanade, museums and downtown are nearby.

Transportation: Free light rail in downtownnearby.

Local Marine Services

Name: Commencement Bay Marine Services Phone: (253) 572-2666

Pump-Out: Yes

Fuel: Yes

Haul-Out: Yes

VHF Channel: None

Chandlery: Yes

Other Information: Most marine services and repairs. Limited chandlery items.

Moorage

Moorage is with: Marina

GPS: 47 ° 15.377 N 122 ° 26.117 W

Location: On west side (starboard entering waterway) of Thea Foss Waterway off South end of Commencement Bay. Marina is on right before first bridge.

Dockage: Max slip size 50 foot

Restricted Dates:

Boater's Contact: Office

Contact Phone: 253-272-4404

Time Limit: once per calendar quarter per boat complimentary.

Rafting: Not Allowed

Terms: Assigned vacant slip. Additional space may be available; check with office. Reservations on day of arrival only. Noon checkout.

Facility Comments: Gate Key \$20 deposit. Power \$5.00/day. Noon check-out.

Power: 30A

WiFi: Yes

Water on dock: Yes

Restrooms Yes

Showers: Yes

Alternative Mooring Options: Marina

Alternative Mooring Notes: Several marinas in the waterway; other yacht clubs in the area.



Hidden Harbor Yacht Club

Region: Seattle Area WA USA

2226 Eastlake Ave E #1013 Seattle, WA 98102 USA



Club Information

Commodore

Dave Hoffman dhoffma1@comcast.net 425-419-9422

Club Contact Phone: Email: info@hhycseattle.com WEB page: https://www.hhycseattle.com

Local Area

Laundry: Yes Restaurants: Transportation:

Local Marine Services

Name:

Phone:

Pump-Out: Yes

Fuel: No

Haul-Out: No

VHF Channel: 17

Chandlery: Yes

Other Information: There is a gas fuel dock just to the east (Northlake Marina). Easy walk to groceries, drug store, restaurants, and banks. Take a sight seeing flight on Kenmore Air or a dingy ride up the Sammamish river.

Moorage

Moorage is with: Marina

GPS: 47° 39.515 N 122° 22.698W

Location: Fisherman's Terminal, inside the Ballard Locks approx. 1/2 mile on the south side of the canal

Dockage: 1 Boat per night, 50' Max length Electricity not included.

Restricted Dates: None

Boater's Contact: Harbor Master

Contact Phone: 206-787-3395

Reimbursement: When using HHYC's Reciprocal at Fisherman's Terminal make a reservation and pay the marina directly. Mail a copy of both your receipt and eligible reciprocal Yacht Club membership card to Hidden Harbor Yacht Club, P.O. Box 7176, Covington, WA 98042. Request for refund must be received within 60 days of use.

Time Limit: First night free, 2nd night reimbursed at 50%. Electricity not included.

Rafting: Not Allowed

Terms: When using HHYC's Reciprocal at Fisherman's Terminal Harbormaster pay the marina directly and mail a copy of both your receipt and eligible reciprocal Yacht Club membership card to Hidden Harbor Yacht Club, P.O. Box 7176, Covington, WA 98042. Request for refund must be received within 60 days of use.

Facility Comments: Great location for visiting Seattle. Jus inside the locks it provides several restaurants and bars. A short distance to the Ballard area with multiple restaurants and shopping.

Power: 30A,50A

WiFi: Yes

Water on dock: Yes

Restrooms Yes

Showers: No

Alternative Mooring Options: None

Alternative Mooring Notes: Overnight anchoring in Lake Union and Lake Washington prohibited with the exception of Andrew's Bay next to Seward Park.



Rose City Yacht Club

3737 NE Marine Drive Portland, OR 97211 USA

Region: Portland Area OR USA



Club Information

Commodore

Gary Brown gary@brownz.com 503-201-4583

Club Contact Phone: 503-282-2049

Email:

WEB page: https://rosecityyachtclub.org

Club House

Hours: day time, need key other hours Comments: Full kitchen, bathrooms, & trading library. Join in social events or meetings.

Local Area

Laundry: No

Restaurants: Salty's fine dining adjacent to moorage. The Sextant Bar and Galley. The Deck.

Transportation: Bus within walking distance. Or Taxi service.

Local Marine Services

Name: Schooner Creek Boat Works Phone: 503-735-0569 Pump-Out: No Fuel: No Haul-Out: Yes VHF Channel: Chandlery: Yes Other Information: Fuel, Pump-Out, & maintenance available at Donaldson's I

maintenance available at Donaldson's Marina next to RCYC. Rogers Marine for electronic issues.

Moorage

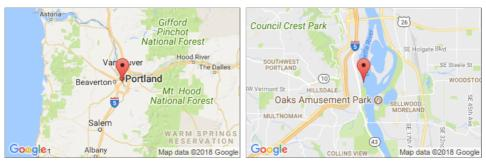
Moorage is with: Yacht Club GPS: 45° 36.084' N 122° 37.576' W Location: RCYC docks on Columbia River -Mile # . West of the I-205 Bridge. Dockage: 500' guest dock. **Restricted Dates:** Boater's Contact: Rick Samuels - Port Captain Contact Phone: 503-799-4255 Time Limit: Up to 1 week Rafting: Not Allowed Terms: Contact before arrive. No power except in slips. Facility Comments: See clubhouse info. Power: 30A WiFi: Yes Water on dock: Yes Restrooms Yes Showers: Yes Alternative Mooring Options: None



Willamette Sailing Club

Region: Portland Area OR USA

P.O. Box 69385 — 6336 S.W. Beaver Avenue Portland, OR 97239 USA



Club Information

Commodore Mark Sandifer commodore@willamettesailingclub.com Club Contact Phone: 503-246-5345 Email: office@willamettesailingclub.com WEB page: https://http://www.willamettesailingclub.com/

<u>Club House</u> Hours: varies Comments: Floating Clubhouse

Local Area

Laundry: No Restaurants: No Transportation: on bus route- 10 mins from downtown

Local Marine Services

Name: Phone: Pump-Out: No Fuel: No Haul-Out: No VHF Channel: none Chandlery: No Other Information: No

Moorage

Moorage is with: Yacht Club GPS: 45° 28.71' N 122° 40.19' W Location: contact info Dockage: call office for assignment **Restricted Dates:** Boater's Contact: David Valentine Contact Phone: 503-246-5345 Time Limit: Up to two weeks Rafting: Not Allowed Terms: acceptable location to place boats without assigned moorage is the South side of the launching ramp. **Facility Comments:** Power: None WiFi: No Water on dock: No Restrooms Yes Showers: Yes Alternative Mooring Options: None



Hood River Yacht Club

Region: Columbia River OR OR USA

PMB Box# 147 — 2149 Cascade Ave. Suite 106A Hood River, OR 97031 USA



Google

Moorage

Club Information

Commodore

Doug Archbald 541-490-7846

Club Contact

Phone:

Email:

WEB page: https://hryc.clubexpress.com/

<u>Club House</u> Hours: Open during special events and club

races.

Comments:

Local Area

Laundry: No

Restaurants: Shops and restaurants are available across the street from the marina. Downtown Hood River is about 1 mile away (mostly via footpath).

Transportation: None

Local Marine Services

Name:

Phone:

Pump-Out: Yes

Fuel: Yes

Haul-Out: No

VHF Channel:

Chandlery: No

Other Information: There is a launch ramp with depth typically able to accommodate sail boats with up to 5' of draft.

Moorage is with: Marina GPS: 45° 42.776' N 121° 30.173' W

Location: Side tie docks on the east end of the Hood Rive ramp.

Dockage:

Restricted Dates:

Boater's Contact:

Contact Phone: 541 386-1645

Time Limit: 10-day limit for "non-trailerable" boats over 26 boats under 26 feet in length

Rafting: Allowed

Terms:

Facility Comments: For full details of HRYC's reciprocal in https://hryc.clubexpress.com/content.aspx?page_id=22&c

Power: None

WiFi: No

Water on dock: No

Restrooms Yes

Showers: Yes

Alternative Mooring Options: Anchorage

Alternative Mooring Notes: Tenable anchorage may be h and stern anchors are recommended, and beware of low v



Astoria Yacht Club

P.O. Box 323 Astoria, OR 97103 USA Region: Columbia River OR USA



Club Information

Commodore

Commodore1@astoriayachtclub.com

Club Contact

Phone: NA

Email: astoriayachtclub@gmail.com

WEB page: https://www.astoriayachtclub.com

Club House

Hours: Open for special events Comments: Located on the SE corner of the West Basin Port Of Astoria Building, 10 Pier One, Astoria, OR

Local Area

Laundry: Yes

Restaurants: Portway Tavern on Marine Drive Waterfront Seafood Shop in West Basin

Transportation: Taxi, Historic Waterfront Trolley (summer season)

Local Marine Services

Name: Phone: Pump-Out: Yes Fuel: Yes Haul-Out: Yes VHF Channel: Chandlery: Yes Other Information: Fuel Dock 503-325-2101

Moorage

Moorage is with: Marina

GPS: 46° 11.450' N 123° 51.347' W

Location: Astoria West Mooring Basin - Mile # 14

Dockage: 2 Slips - First come first serve basis. **Restricted Dates:**

Boater's Contact: Office / Harbor Master

Contact Phone: 503-325-8279 / 503-791-7731 (cell)

Time Limit: 1 night/2 weeks.

Rafting: Not Allowed

Terms: Contact Harbor Master for slip assignment. If after hours, use transient slip on end of B & C Docks.

Facility Comments: Astoria accomodates every size boat and ship imaginable, with cruise ships and cargo carriers within 500' of the marina during the summer months.

Power: 20A

WiFi: No

Water on dock: Yes

Restrooms Yes

Showers: Yes

Alternative Mooring Options: None

Alternative Mooring Notes: Possible mooring at East end basin. Check with harbormaster.



Cathlamet Yacht Club

P.O. Box 665 Cathlamet, WA 98612 USA Region: Columbia River WA USA



Club Information

Commodore

Bill Peterson ward8866@gmail.com 360-953-0407

Club Contact Phone: Vicki Bucklin 360-200-2042 Jim Bucklin 360-487-9777

Email: cathlametyachtclub@gmail.com WEB page: https://cathlametyachtclub.org

Local Area

Laundry: Yes

Restaurants: Yes. Full grocery, hardware, restaurants, brewery & other services available in Cathlamet.

Transportation:

Local Marine Services

Name: Phone: Pump-Out: Yes Fuel: Yes Haul-Out: No VHF Channel: 16 or 68 Chandlery: No Other Information: rental cabins, yurts and RV hookups at the marina

Moorage

Moorage is with: Marina GPS: 46° 12.35' N 123° 23.20' W Location: Columbia River - Mile #38 (26 miles from Columbia R Bar)

Dockage: Lots of room

Restricted Dates:

Boater's Contact: Todd Souvenir

Contact Phone: 360-795-3501

Time Limit: 1 night / 2 weeks. FCFS.

Rafting: Allowed

Terms: Double slips and side ties - cleats. Pay for power. Some 50A also available.

Facility Comments:

Power: 30A

WiFi: Yes

Water on dock: Yes

Restrooms Yes

Showers: Yes

Alternative Mooring Options: Mooring Balls Alternative Mooring Notes: Two mooring balls available in the Elochoman Slough near the marina.



Longview Yacht Club

P.O. Box 1730 Longview, WA 98632 USA Region: Columbia River WA USA



Club Information

Commodore

John Flagg commodore@lyc1932.org 360-957-7431

Club Contact Phone: 360-425-9377 Email: portcaptain@lyc1932.org WEB page: https://www.lyc1932.org

Club House

Hours: Comments: Physical Address 6021 Willow Grove Rd, Longview. (No mail receptacle.)

Local Area

Laundry: No

Restaurants: Our clubhouse has kitchen facilites available, and phone numbers of local restuarants that can deliver. There are no services withing walking distance.

Transportation: None

Local Marine Services

Name: Phone: Pump-Out: No Fuel: Yes Haul-Out: Yes VHF Channel: Chandlery: No Other Information: Pump outs available at Rainier, Kalama and Cathlamet

Moorage

Moorage is with: Yacht Club GPS: 46° 10.077' N 123° 02.956' W Location: Protected channel near Fisher Island

Dockage: four slips, but would try to accommodate larger groups

Restricted Dates:

Boater's Contact: Port Captain Mark Miller

Contact Phone: 360-751-5245(cell)

Time Limit: 2 nights

Rafting: Allowed

Terms: Mooring on sides of clubhouse or boathouse.

Facility Comments: Fuel, water, and Ice are also available.

Power: 30A

WiFi: Yes

Water on dock: Yes

Restrooms Yes

Showers: Yes

Alternative Mooring Options: None

Alternative Mooring Notes: Boats may moor in Fisher channel if the club docks are full.



Oakland Yacht Club

1101 Pacific Marina Alameda, CA 94501 USA Region: Northern California CA USA



Club Information

Commodore

Owen Bottler Commodore@oaklandyachtclub.com 510-522-6868

Club Contact Phone: 510-522-6868 Email: Gm@oaklandyachtclub.com

WEB page: https://http://www.oaklandyachtclub.net/

Club House Hours: Clubhouse 6 days a week closed Monday. 9am to 6pm Comments:

Local Area

Laundry: Yes

Restaurants: Yes, many within walking distance. A major grocery store and pharmacy. **Transportation:** Taxi and a bus within 200 yards.

Local Marine Services

Name: Grand Marina Phone: (510) 865-1200 Pump-Out: Yes Fuel: Yes Haul-Out: Yes VHF Channel: Chandlery: Yes Other Information:

Moorage

Moorage is with: Yacht Club GPS: 37° 47.008N 122° 15.906W Location: In estuary in front of Club House Dockage: 200ft Guest Dock and on occasions other member's slips if they are gone.

Restricted Dates:

Boater's Contact: Call the Office

Contact Phone: 510-522-6868

Time Limit:

Rafting: Not Allowed

Terms:

Facility Comments: Wonderful restaurant. Call for hours.

Power: 30A

WiFi: Yes

Water on dock: Yes

Restrooms Yes

Showers: Yes

Alternative Mooring Options: None



Ventura Yacht Club

1755 Spinnaker Drive Ventura, CA 93001 USA Region: Southern California CA USA



Club Information

Commodore

John Sugden

Club Contact

Phone: (805) 642-0426

Email: office@venturayachtclub.org

WEB page: https://http://www.venturayachtclub.org

Club House

Hours: Office: Tuesday - Sunday, 9 a.m. - 5p.m. ; Kitchen and Bar Service: Friday - Sunday, Hours Vary

Comments: Founded in 1938, Ventura Yacht Club is the oldest yacht club in Ventura County and one of the more unique clubs in the United States. VYC is a full service facility located on the west side of Ventura Harbor between the Ventura Harbor Village and the Channel Islands National Park headquarters.

Local Area

Laundry: Yes

Restaurants: The Ventura Yacht Club shares a marina with the Ventura Harbor Village which has a plethora of dining and shopping locations.

Transportation: Uber/Lyft

Local Marine Services

Name: Ventura Port District Phone: (805) 642-8538 Pump-Out: Yes Fuel: Yes Haul-Out: Yes VHF Channel: 16 Chandlery: Yes Other Information: venturaharbor.com

Moorage

Moorage is with: Yacht Club

GPS: 34° 14.747N 119° 15.938W

Location: West side of Ventura Harbor. North of Island Packers Cruises.

Dockage: 240' Length Guest Dock

Restricted Dates:

Boater's Contact: Waterfront Activities Manager, Braedon Baum

Contact Phone:

Time Limit: Up to three initial nights are free with guest slips, consistent with reciprocal yacht club. Guest slips are available up to 14 days for a nominal fee.

Rafting:

Terms: Guest Dock Request and Guest Dock Rules located on venturayachtclub.org/visitors

Facility Comments: VYC owns and operates a 90 slip marina for members and maintains a spacious 240-foot guest dock for members and visitors with yacht club reciprocity. The club also has a two-ton hoist and dry storage.

Power: 30A WiFi: Yes

Water on dock: Yes

Restrooms Yes

Showers: Yes

Alternative Mooring Options: None



Lahaina Yacht Club

PO Box 12496 Lahaina, HI 96761 USA Region: Hawaii HI USA



Club Information

Commodore

Linda Ricabaugh Commodore@LYC.us (808) 661-0191

Club Contact Phone: (808) 661-0191 Email: Office@LYC.US WEB page: https://www.lyc.us

Local Area

Laundry: No Restaurants: Transportation: Bus, taxi and Uber

Local Marine Services

Name: Marine services are very limited on Maui. Phone:

Pump-Out: Yes Fuel: Yes Haul-Out: No VHF Channel: Lahaina Harbor 68 Chandlery: No Other Information:

Moorage

Moorage is with: GPS: 20° 52.539N 156° 40.80W Location: See "Mooring Info" at LYC.US

Dockage: None, mooring bouys only

Restricted Dates: All mooring balls are reserved for several days in July of even years for Vic-Maui race boats.

Boater's Contact: Monica Lodato

Contact Phone: (808) 661-0191

Time Limit: Max. stay for anyone at a mooring is 14 Days, unless otherwise agreed upon in writing.

Rafting: Not Allowed

Terms:

Facility Comments: Showers, restrooms and WiFi available at the clubhouse.

Power: None

WiFi: No

Water on dock: Yes

Restrooms Yes

Showers: No

Alternative Mooring Options: Mooring Balls, Anchorage



Juneau Yacht Club

P.O. Box 20146 — 1301 Harbor Way Juneau, AK 99801 USA Region: Inside Passage Alaska AK USA



Club Information

Commodore

James Bibb jamesbibb@me.com 907-321-4265

Club Contact Phone: 907-586-2911 Email: admin@juneauyc.org WEB page: https://www.juneauyc.org

Club House

Hours: Thursdays Social Hour 5-7PM (light dinner); Quarterly, Third Thursdays, Full Dinner, Program and Meeting 5-8:30PM Comments: Rentable Meeting space with full kitchen, audio visual equipment, separate bar

Local Area

Laundry: Yes

Restaurants: Within downtown Juneau area and Auke Bay

Transportation: Bus, taxi, car rentals available

Local Marine Services

Name: Harri Commercial Marine Phone: 907-789-4225 Pump-Out: Yes Fuel: Yes Haul-Out: Yes VHF Channel: 16 & 73 Chandlery: Yes Other Information: Fuel available at or near most marinas.

Moorage

Moorage is with: Marina

GPS: 58 deg; 18.324' N 134 deg; 26.062' W **Location:** Three harbors in Gastineau Channel and one in Auke Bay.

Dockage: Seasonally variable but plenty available most summers.

Restricted Dates:

Boater's Contact: Harbormaster

Contact Phone: 907-586-5255

Time Limit:

Rafting: Allowed

Terms: Publc harbor facilities operated by Juneau Harbormaster, Rafting allowed at Statter Harbor

Facility Comments: Some facilities with limited services

Power: 15A,30A,50A

WiFi: No

Water on dock: Yes

Restrooms Yes

Showers: Yes

Alternative Mooring Options: None

Alternative Mooring Notes: Downtown harbors: DOUGLAS, HARRIS, AURORA Auke Bay harbor: STATTER are all managed by Juneau City Docks and Harbors Staff.